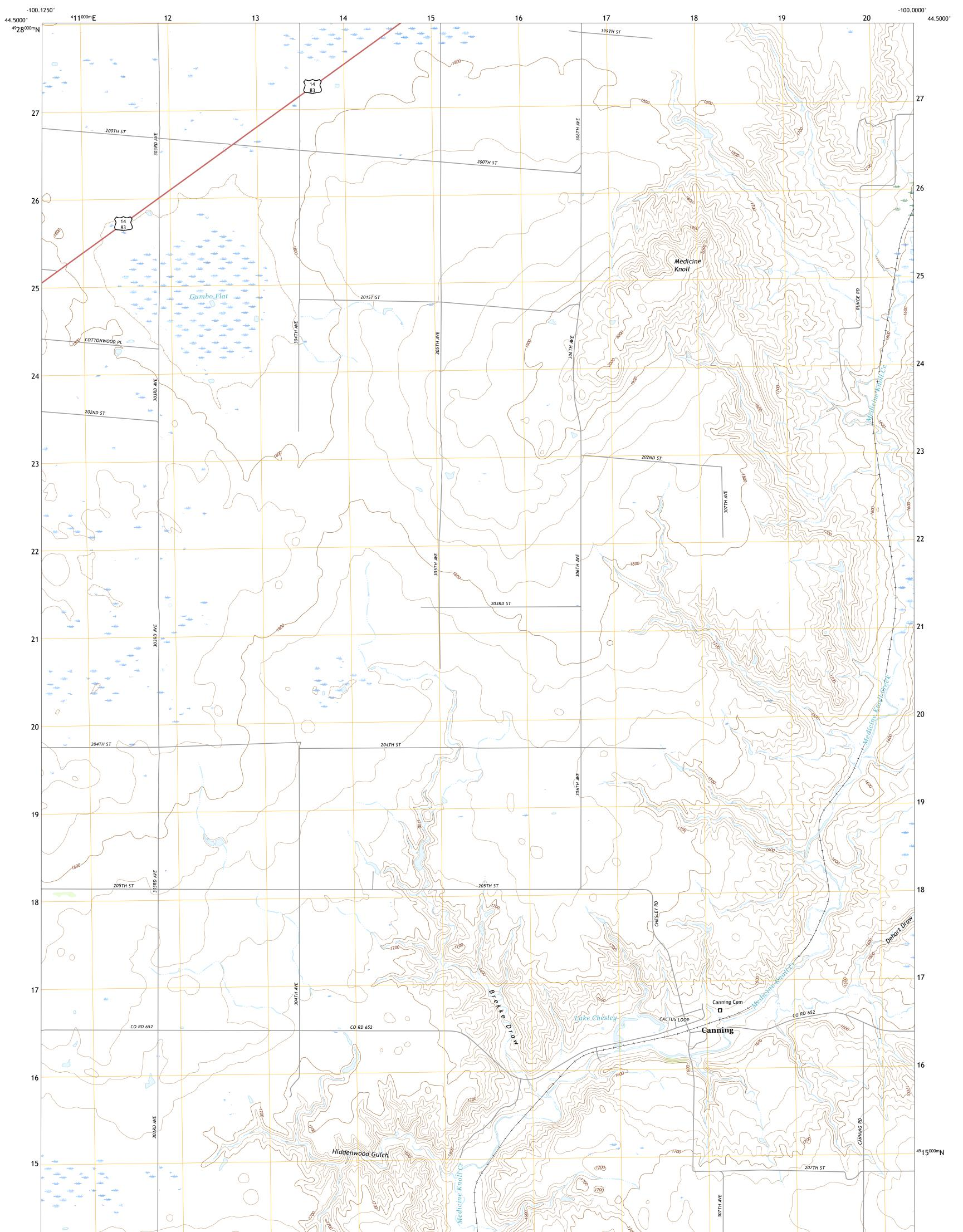
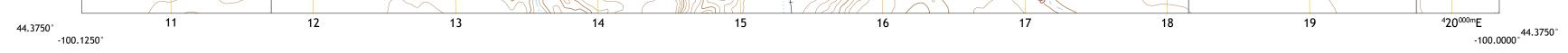




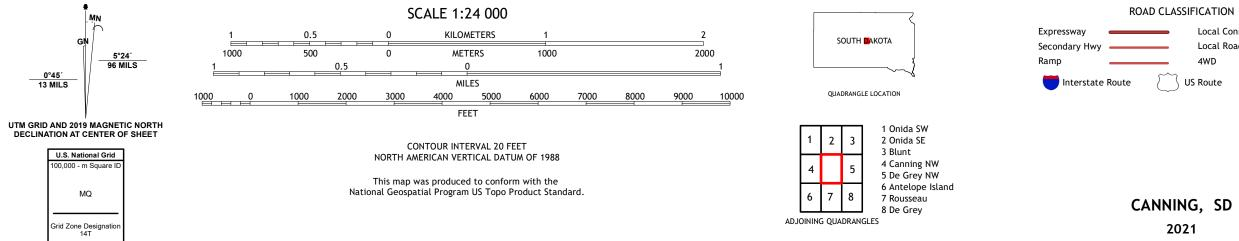
CANNING QUADRANGLE SOUTH DAKOTA - HUGHES COUNTY 7.5-MINUTE SERIES





Produced by the United States Geological Survey North American Datum of 1983 (NAD83) World Geodetic System of 1984 (WGS84). Projection and 1 000-meter grid:Universal Transverse Mercator, Zone 14T This map is not a legal document. Boundaries may be generalized for this map scale. Private lands within government reservations may not be shown. Obtain permission before entering private lands.

Imagery......NAIP, August 2020 - August 2020 Roads......ONIP, August 2020 - August 2020 Names......GNIS, 1980 - 2019 Hydrography......GNIS, 1980 - 2019 Contours.....National Hydrography Dataset, 2005 - 2019 Contours.....National Elevation Dataset, 2007 Boundaries.....Multiple sources; see metadata file 2019 - 2021 Public Land Survey System......BLM, 2017 Wetlands......BLM, 2017



ROAD CLASSIFICATION Local Connector Local Road \_\_\_\_\_ 4WD \_\_\_\_\_ US Route State Route

2021

