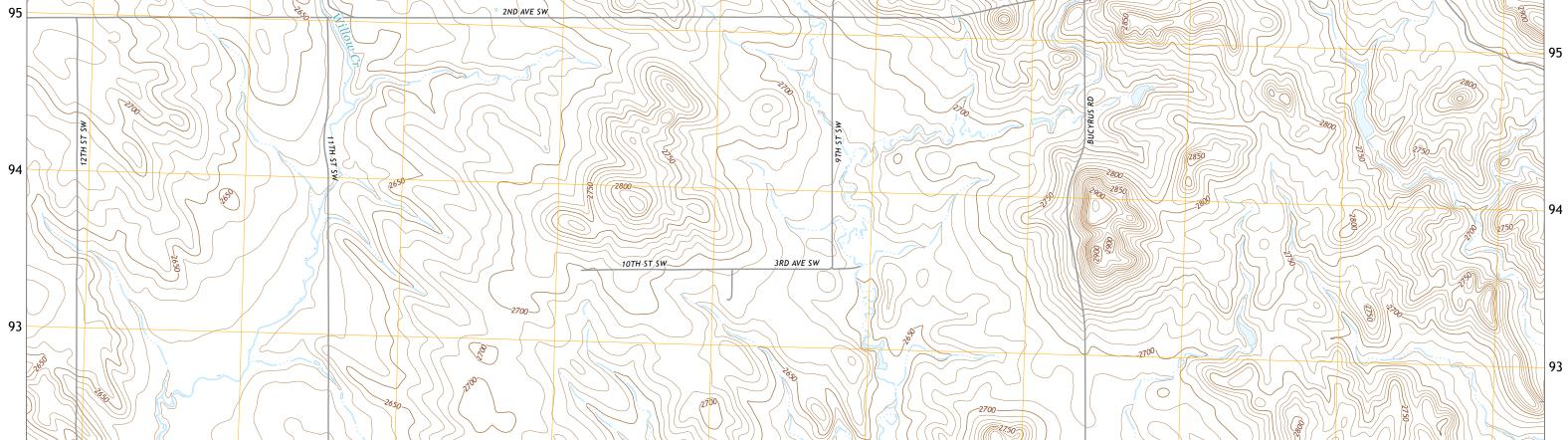
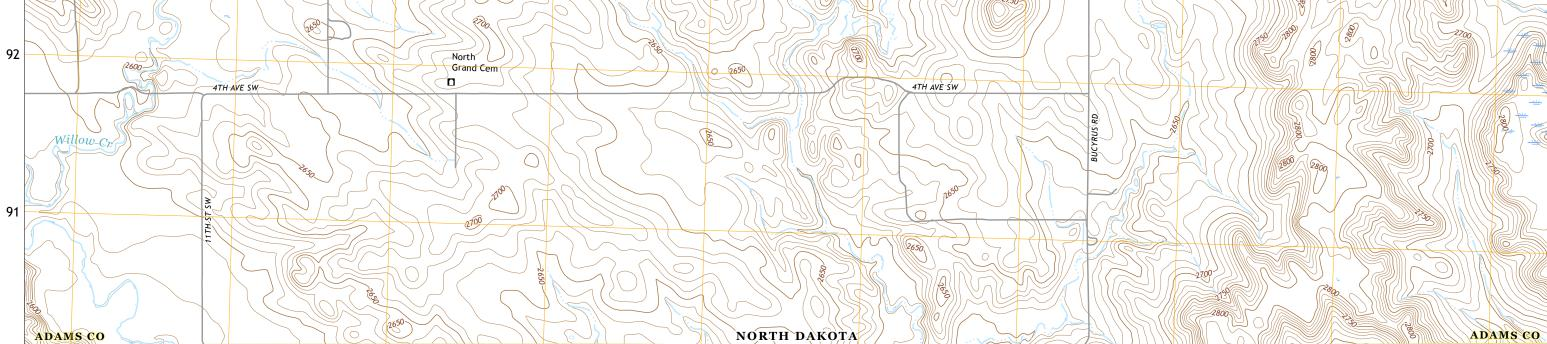
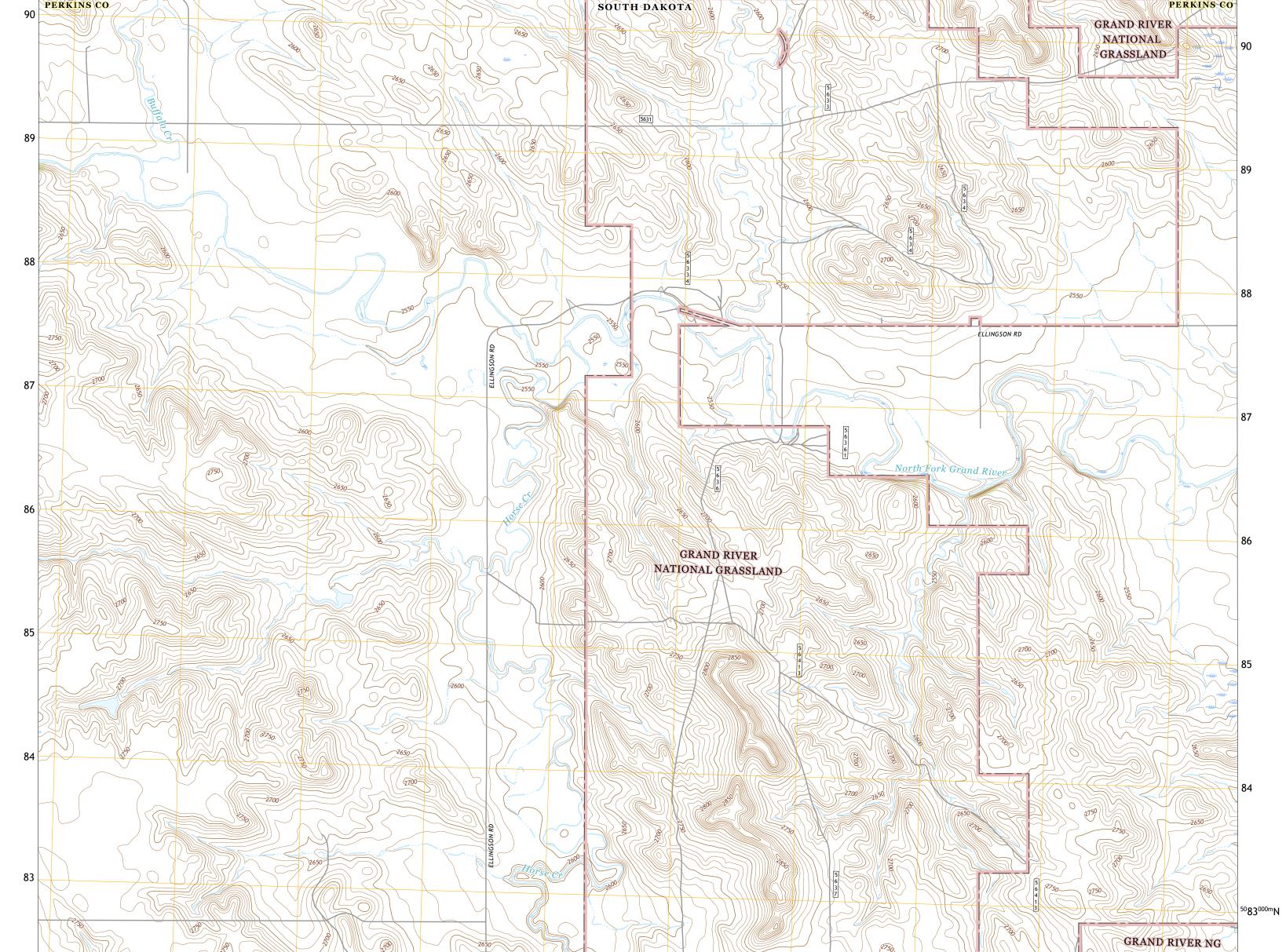


U.S. DEPARTMENT OF THE INTERIOR



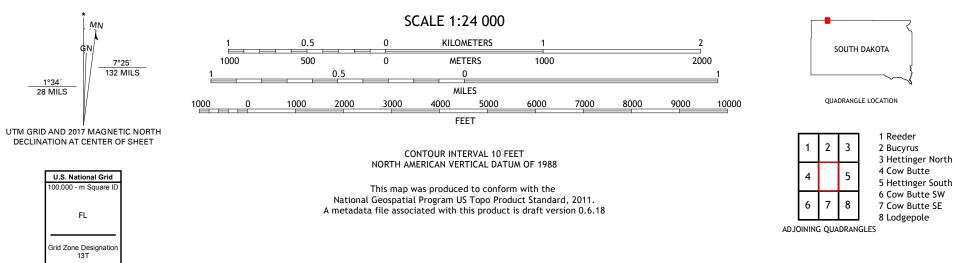


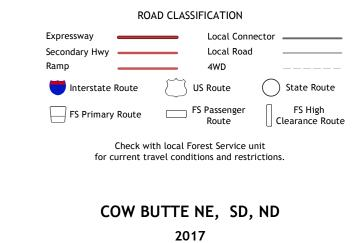




**Produced by the United States Geological Survey** North American Datum of 1983 (NAD83) World Geodetic System of 1984 (WGS84). Projection and 1 000-meter grid:Universal Transverse Mercator, Zone 13T This map is not a legal document. Boundaries may be generalized for this map scale. Private lands within government reservations may not be shown. Obtain permission before entering private lands.

magery	NAIP, June 2016 - October 2016
Roads	U.S. Census Bureau, 2016 - 2017
Roads within US For	est Service LandsFSTopo Data
	with limited Forest Service updates, 2015 - 2017
Names	GNIS, 2017
-lydrography	National Hydrography Dataset, 2004 - 2011
Contours	National Elevation Dataset, 2009 - 2012
3oundariesMulti	ple sources; see metadata file 2017
Public Land Survey System	BLM, 2016 - 2017
NetlandsFWS	National Wetlands Inventory 1983 - 1985
	-





COW BUTTE NE QUADRANGLE

92

9'

