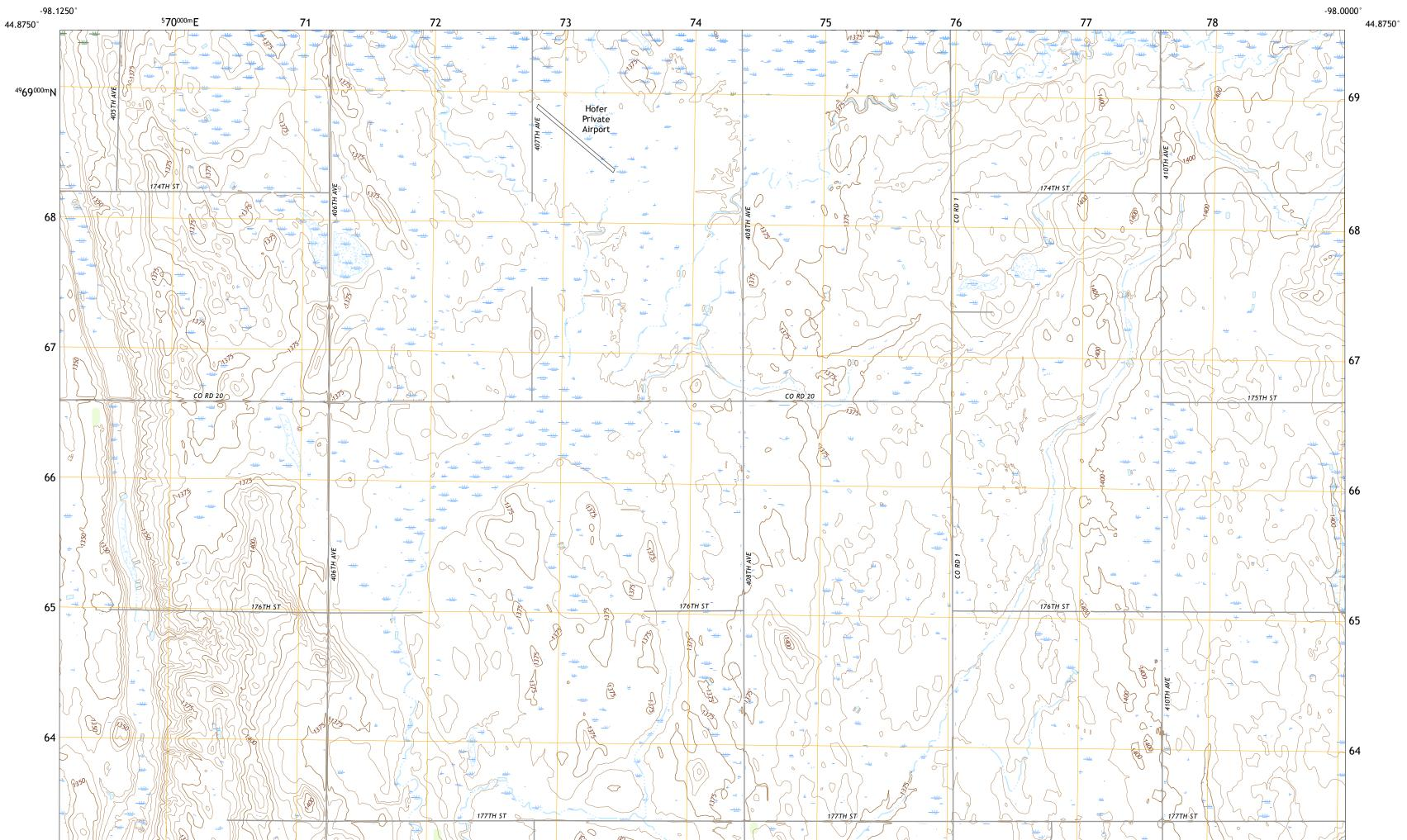


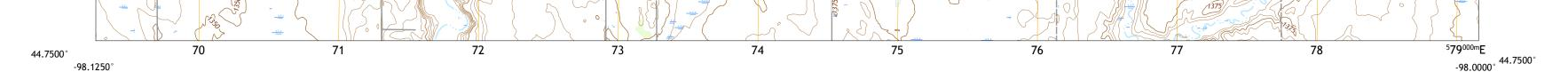
U.S. DEPARTMENT OF THE INTERIOR U.S. GEOLOGICAL SURVEY




DOLAND SE QUADRANGLE SOUTH DAKOTA - SPINK COUNTY 7.5-MINUTE SERIES



oblight of the second of the s				
		406TH AVE		63
	CO/RD 22	oland idee 178TH ST		62
				59



Produced by the United States Geological Survey North American Datum of 1983 (NAD83) World Geodetic System of 1984 (WGS84). Projection and 1 000-meter grid:Universal Transverse Mercator, Zone 14T This map is not a legal document. Boundaries may be generalized for this map scale. Private lands within government reservations may not be shown. Obtain permission before entering private lands.



State Route

NSN. 7643016392956 NGA REF NO. USGSX24K12478