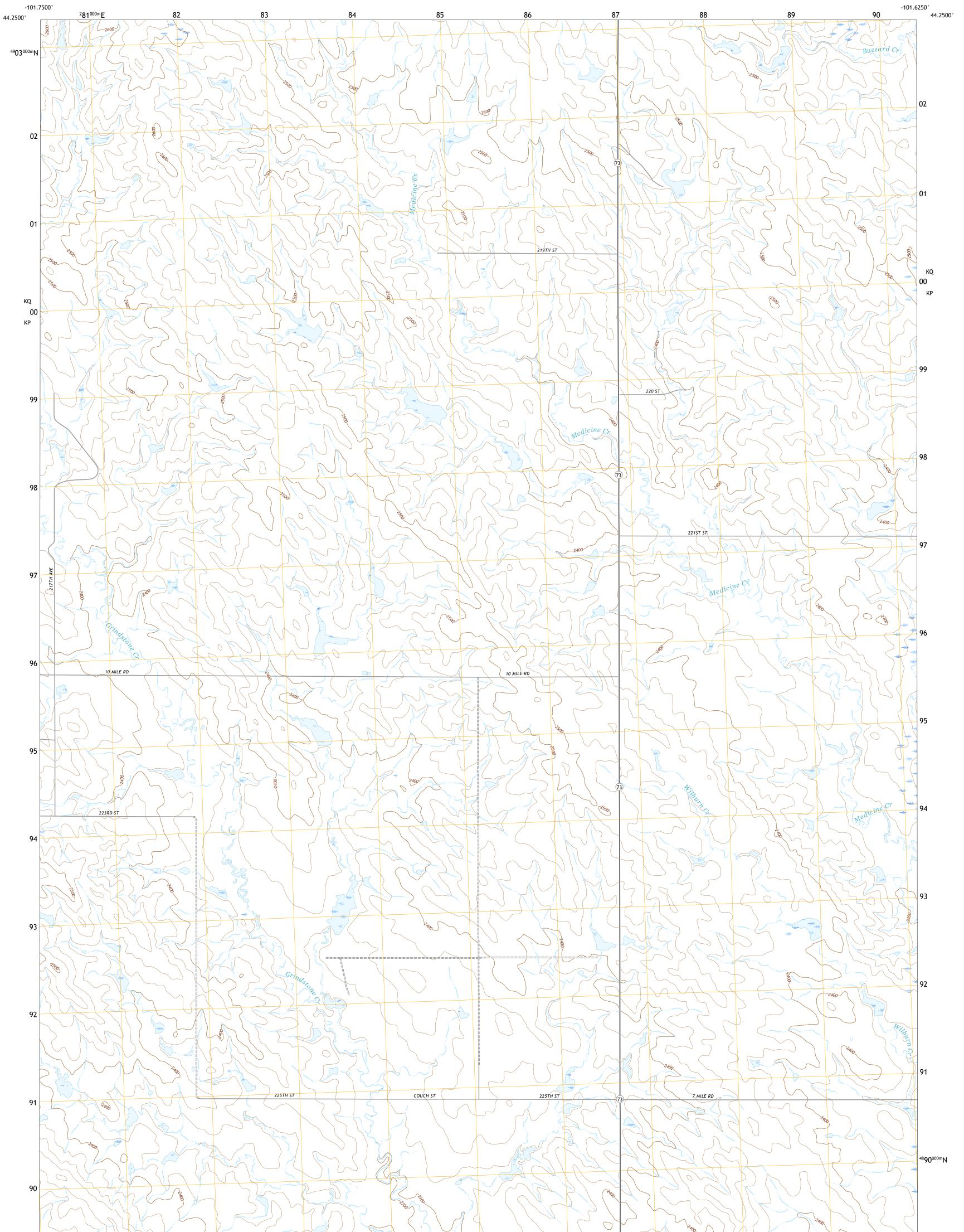
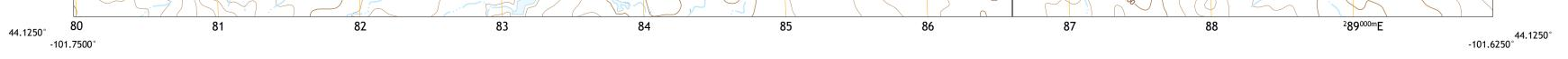


U.S. DEPARTMENT OF THE INTERIOR U.S. GEOLOGICAL SURVEY




ELEVENMILE CORNER QUADRANGLE SOUTH DAKOTA - HAAKON COUNTY 7.5-MINUTE SERIES





Produced by the United States Geological Survey North American Datum of 1983 (NAD83) World Geodetic System of 1984 (WGS84). Projection and 1 000-meter grid:Universal Transverse Mercator, Zone 14T This map is not a legal document. Boundaries may be generalized for this map scale. Private lands within government reservations may not be shown. Obtain permission before entering private lands.



ROAD CLASSIFICATION Local Connector Local Road _____ ____ 4WD _____ US Route State Route

2021

