
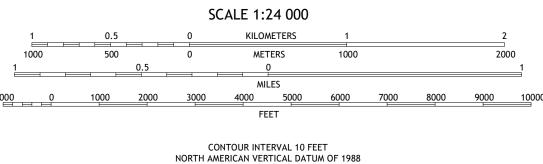


Produced by the United States Geological Survey

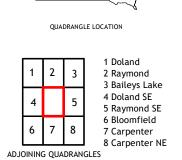


NQ

Grid Zone Designation



This map was produced to conform with the National Geospatial Program US Topo Product Standard.



SOUTH DAKOTA