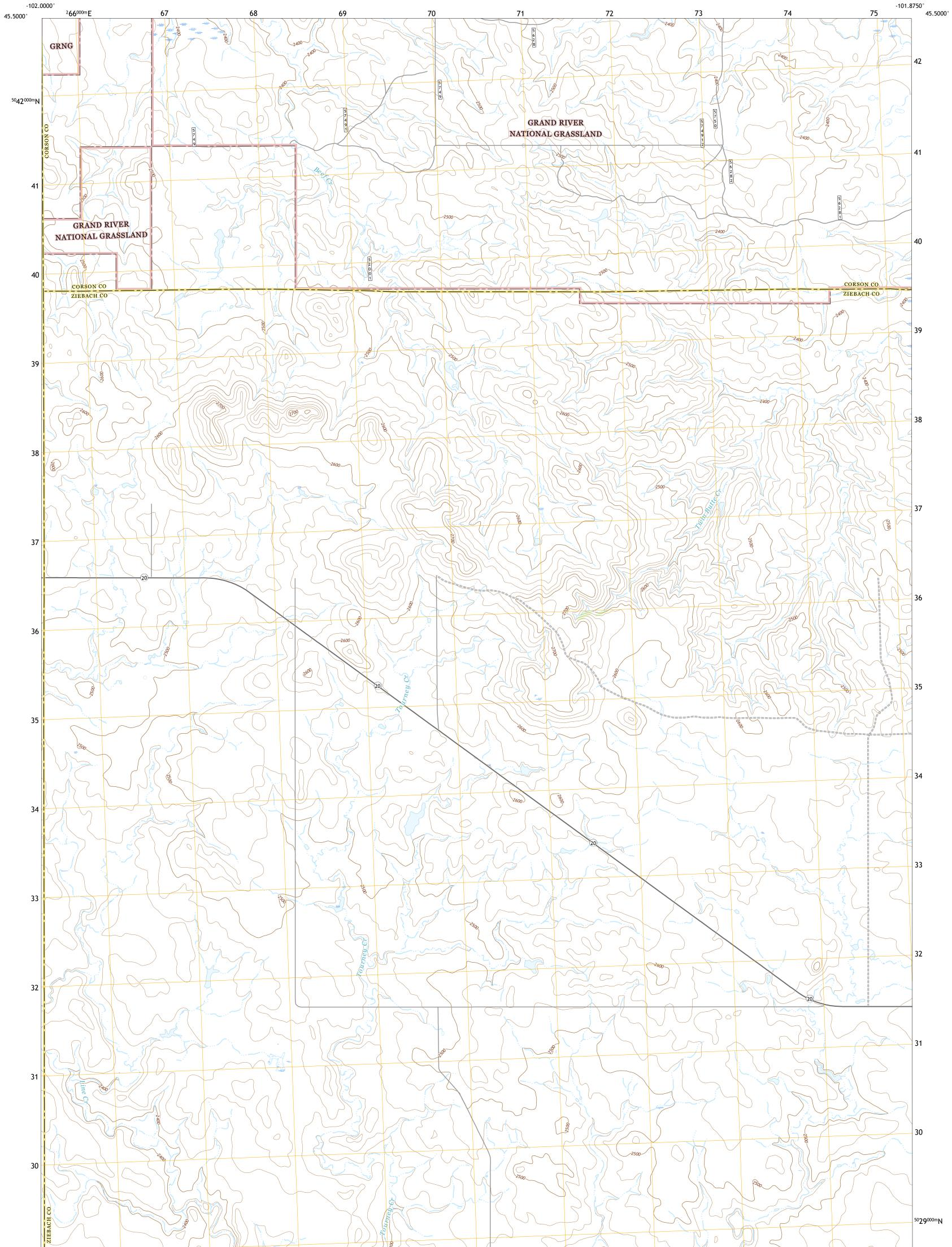
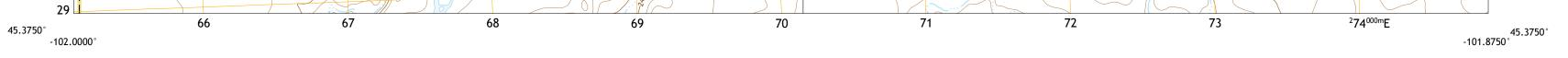



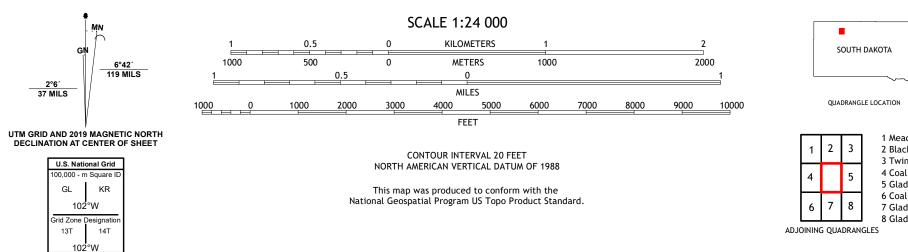
GLAD VALLEY NW QUADRANGLE SOUTH DAKOTA 7.5-MINUTE SERIES

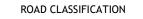


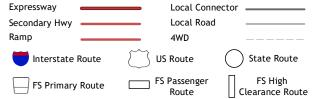


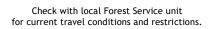
Produced by the United States Geological Survey North American Datum of 1983 (NAD83) World Geodetic System of 1984 (WGS84). Projection and 1 000-meter grid:Universal Transverse Mercator, Zone 13T\14T This map is not a legal document. Boundaries may be generalized for this map scale. Private lands within government reservations may not be shown. Obtain permission before entering private lands.











1 Meadow SE

4 Coal Springs

6 Coal Springs SE 7 Glad Valley SW 8 Glad Valley SE

5 Glad Valley

2 Black Horse Butte 3 Twin Butte

GLAD VALLEY NW, SD

