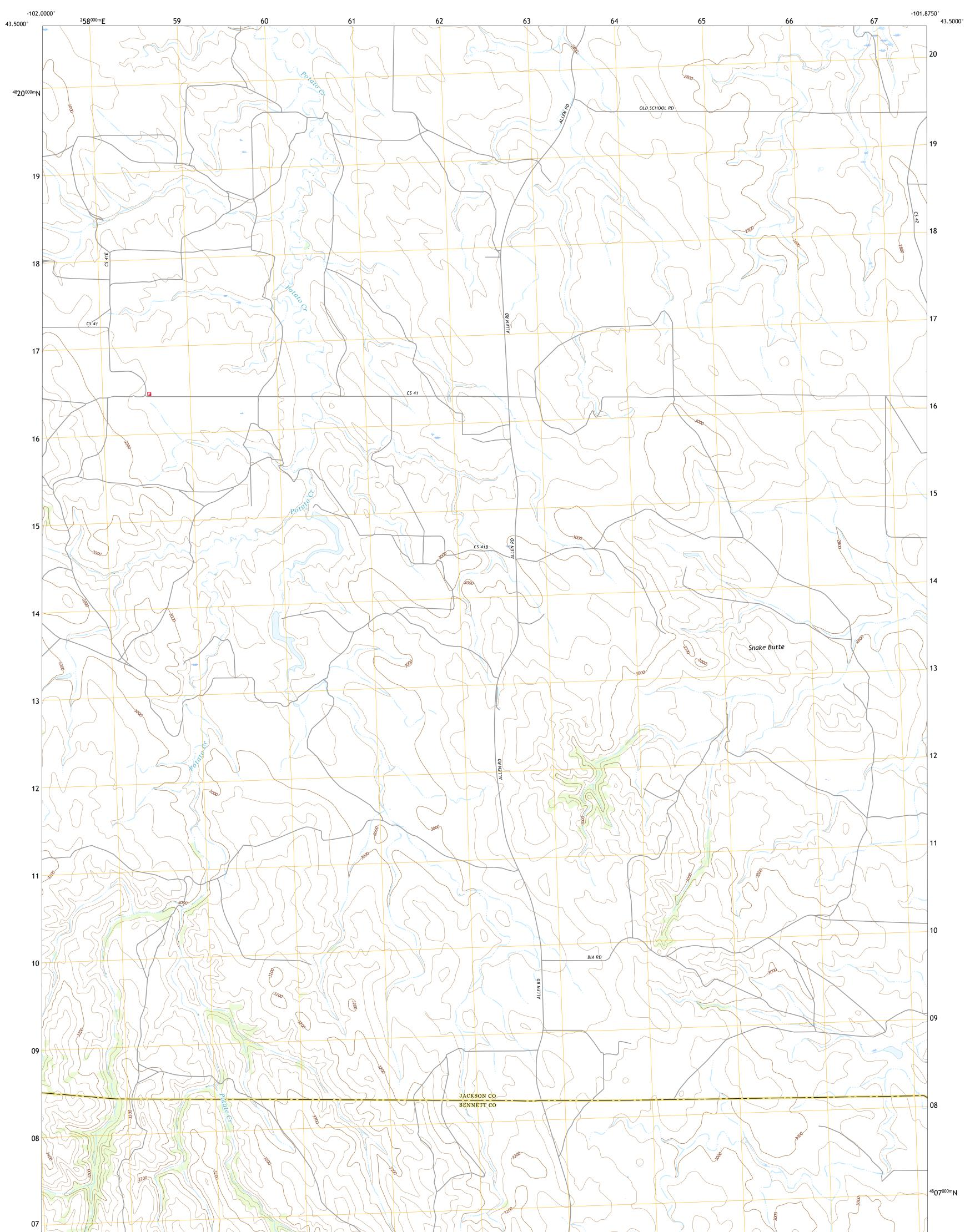
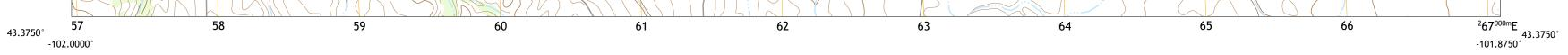


U.S. DEPARTMENT OF THE INTERIOR U.S. GEOLOGICAL SURVEY



HISLE NW QUADRANGLE SOUTH DAKOTA 7.5-MINUTE SERIES

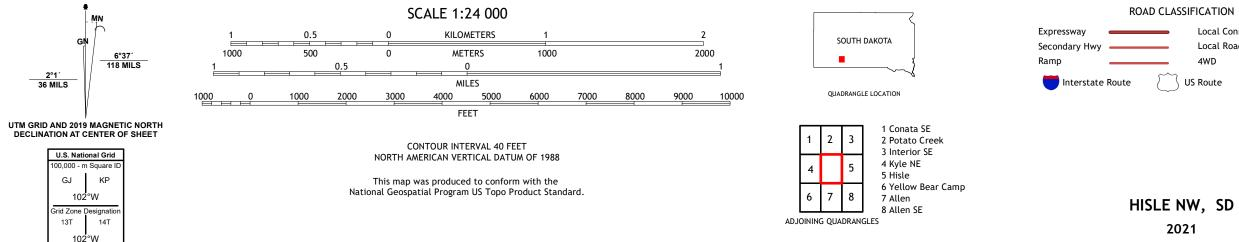




Produced by the United States Geological Survey North American Datum of 1983 (NAD83) World Geodetic System of 1984 (WGS84). Projection and 1 000-meter grid:Universal Transverse Mercator, Zone 13T\14T This map is not a legal document. Boundaries may be generalized for this map scale. Private lands within government reservations may not be shown. Obtain permission before entering private lands.

| Roads |
|---|
| Rodus |
| NamesGNIS, 1980 - 2018 |
| Hydrography |
| Contours |
| BoundariesMultiple sources; see metadata file 2019 - 2021 |
| Public Land Survey SystemBLM, 2017 |
| WetlandsFWS National Wetlands Inventory Not Available |

2°1′ 36 MILS





2021

