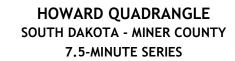
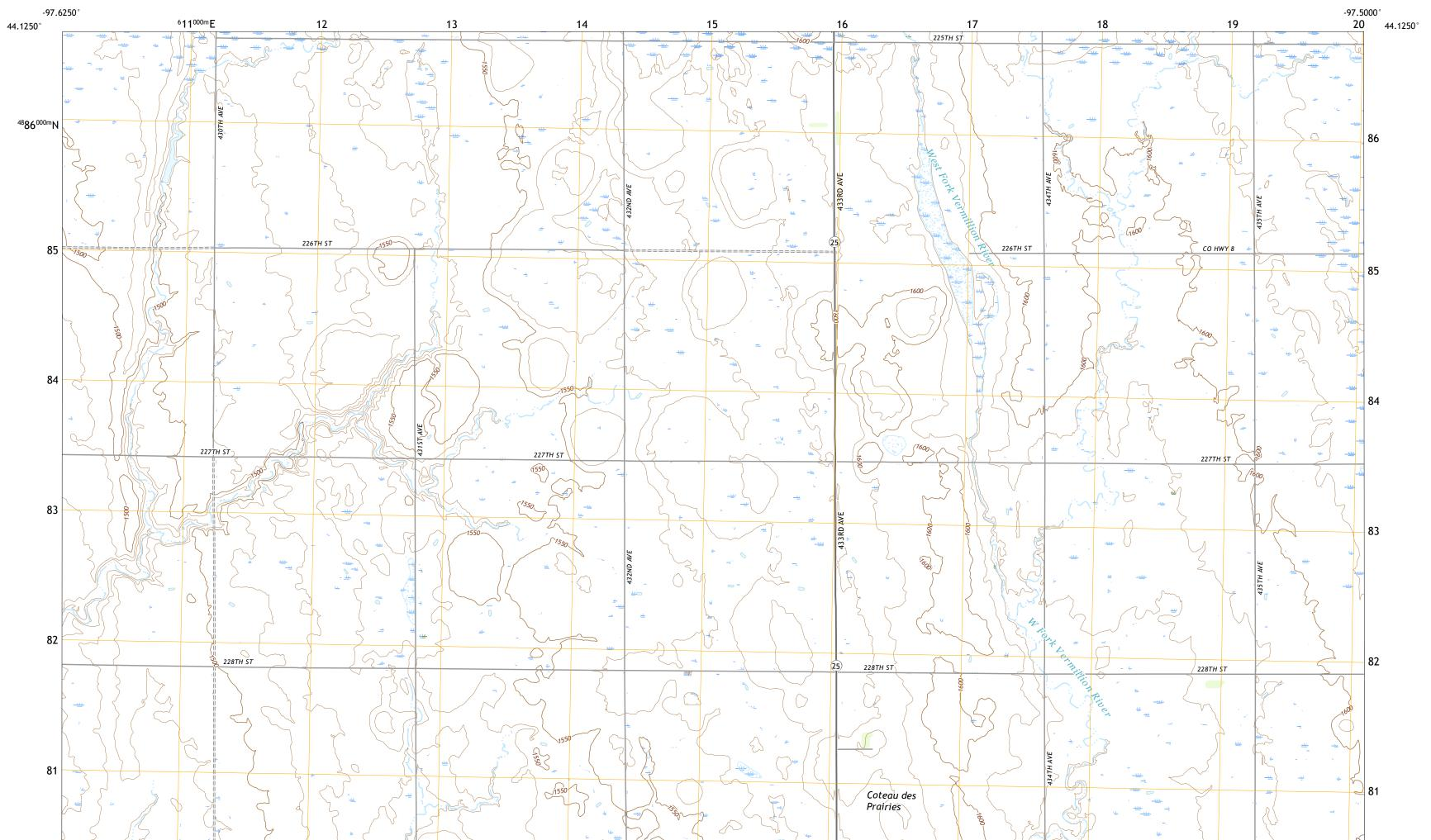


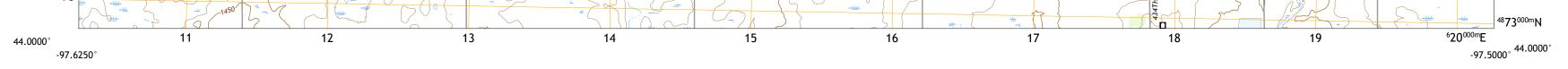
U.S. DEPARTMENT OF THE INTERIOR U.S. GEOLOGICAL SURVEY



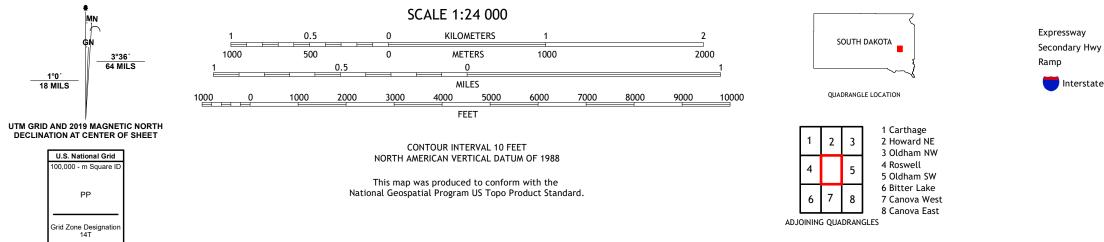




		229TH	ST C				229TH ST		1220				229TH ST			355		≝ 2297H \$T	2009 2009	(n)
80				· · · · · ·		<u><u></u></u>			AVE	- <u>-</u>	±									80
		En el	500	· · · · · [42CM						>	~~			435TH AVI	
70		2~~~~~~~~~~~~~~~~~~~~~~~~~~~~~~~~~~~~~~							ج سے ا							÷			* - * -	V
79				S (1500		4335774VE	· · · · · · · · · · · · · · · · · · ·		202	- <u></u>					***	}		-		79
				Lange	230TH ST						~ 	25		230TH ST		~~~		<u> </u>		₩ ₩
78		~~~~~~~~~~~~~~~~~~~~~~~~~~~~~~~~~~~~~~~			₩					1250			ع - (78
									-w-						$\frac{2}{\sqrt{2}}$	-				
	Autor			3.20	Sol I						in the second se	it		-	**					
77							231ST ST		432ND AVE						Howard Municip Airport	d al t		2315T ST≠	4357H AVE	77
										*				Ø	~ ~	434TH-AVE		ForkVer		
76			30TH AVE									S.					asis -			76
-					<u>بع</u> <u>بع</u> د 0 - د				~~~~~~~~~~~~~~~~~~~~~~~~~~~~~~~~~~~~~~~	=		de la companya de la	-	4550						-
75								33		J. m		25		232ND ST			akota			₩
				· · · · · · · · · · · · · · · · · · ·	₹ ₹ ₹			3/1500				-	433KD AN	$\langle \rangle$		HAZEL ST	N NORTH-L			75
-		4					+ (200 + (200		KE					22	w washing		iner County County Howard			
74			VILAS ST		Vilas	15T AVE	S SO →		432MD						W FARMER	AVE	E HOWARD AVE	FARMER AVE	Saint John's Cem	74
		233RD ST	25 34						25 34	, Zo		RD ST	433RD AVE		34			D ST Joseph's	T = 4321H AVE	
73		A1450				*				15000~~~ (} [→] = + =				AVF				- ' **(
F	± _ <u>₩</u>	1450	$\sum_{i=1}^{n}$	<pre></pre>	\sim		- > ~ / l				<u> </u>				1	4TH				



Produced by the United States Geological Survey North American Datum of 1983 (NAD83) World Geodetic System of 1984 (WGS84). Projection and 1 000-meter grid:Universal Transverse Mercator, Zone 14T This map is not a legal document. Boundaries may be generalized for this map scale. Private lands within government reservations may not be shown. Obtain permission before entering private lands.



 Expressway
 Local Connector

 Secondary Hwy
 Local Road

 Ramp
 4WD

 Interstate Route
 US Route
 State Route

HOWARD, SD

2021

