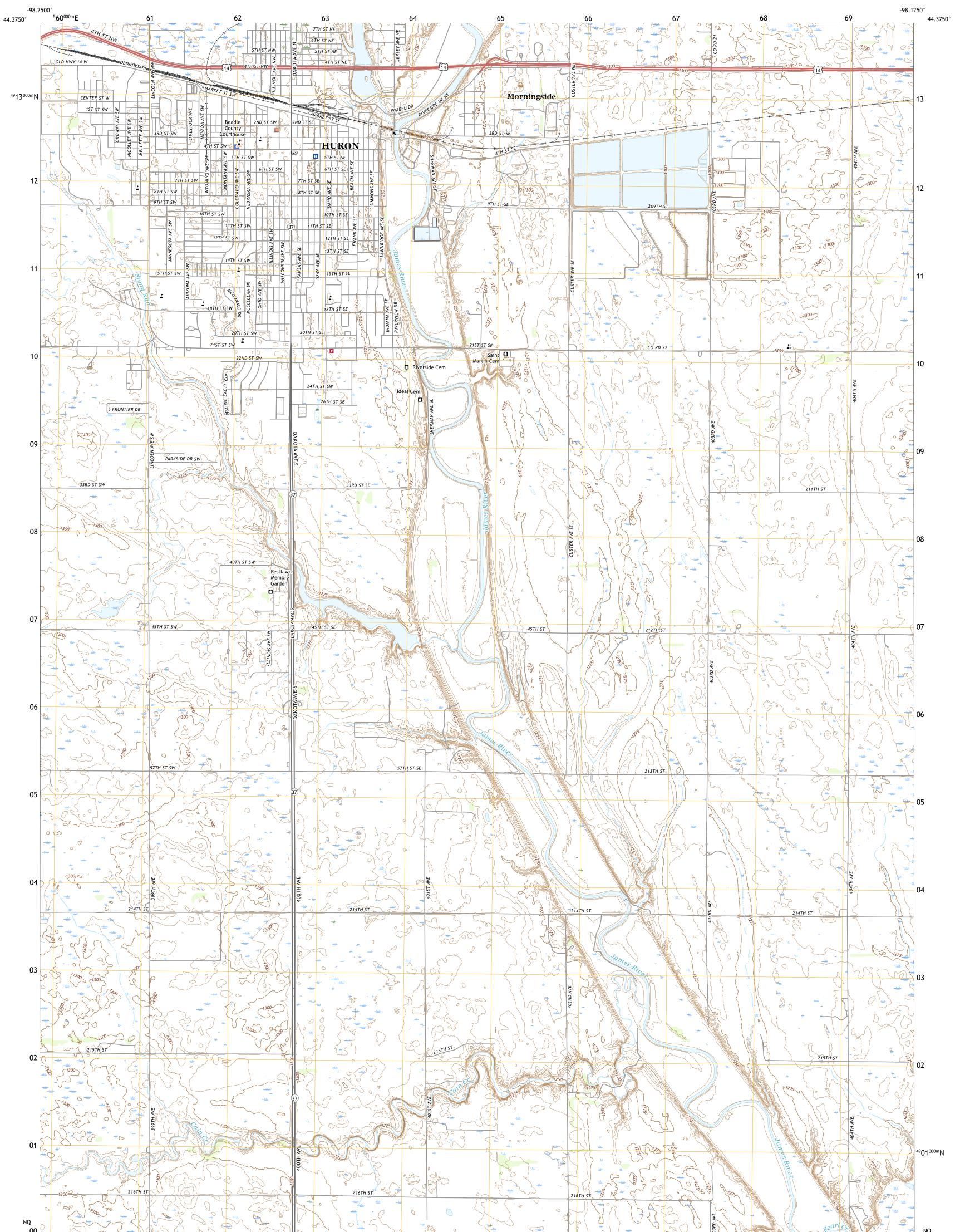



U.S. DEPARTMENT OF THE INTERIOR U.S. GEOLOGICAL SURVEY



HURON QUADRANGLE SOUTH DAKOTA - BEADLE COUNTY 7.5-MINUTE SERIES





Produced by the United States Geological Survey North American Datum of 1983 (NAD83) World Geodetic System of 1984 (WGS84). Projection and 1 000-meter grid: Universal Transverse Mercator, Zone 14T This map is not a legal document. Boundaries may be generalized for this map scale. Private lands within government reservations may not be shown. Obtain permission before entering private lands.

Imagery..... Roads......NAIP, August 2020 - August 2020 U.S. Census Bureau, 2017GNIS, 1980 - 2020 Names.....

 National Hydrography
 Dataset, 2006 - 2019

 Contours
 National Elevation Dataset, 2014

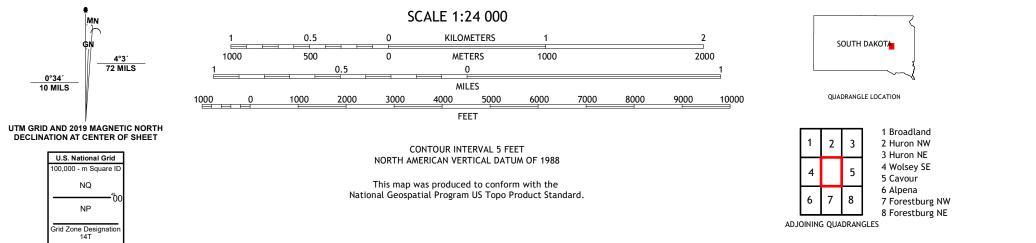
 Boundaries
 Multiple sources; see metadata file 2016 - 2021

 Public
 Land Survey System

 Buttands
 Buttands

 FWS National Wetlands
 Inventory Not Available

 0°34′ 10 MILS





HURON, SD

2021

