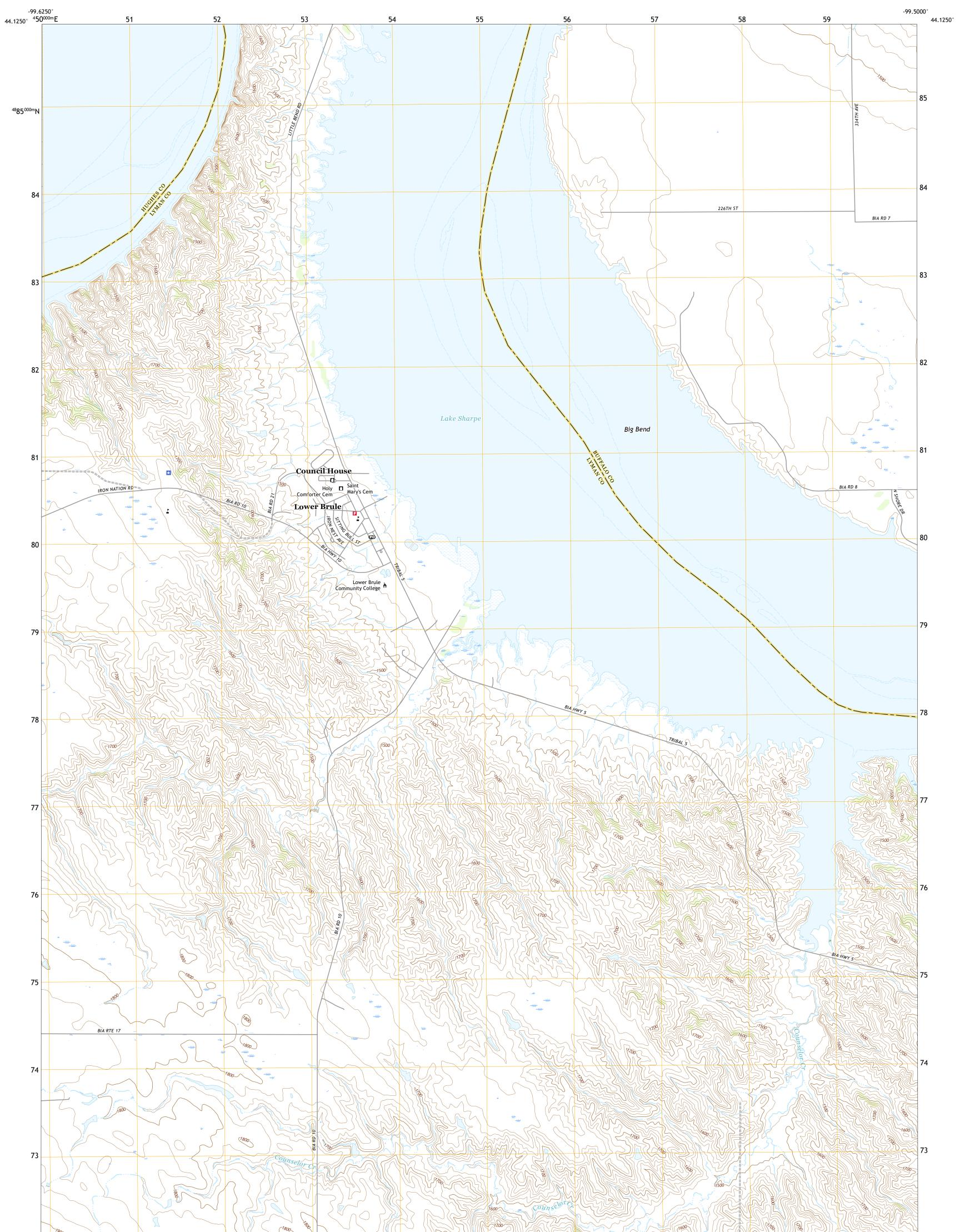
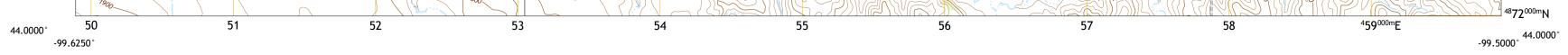




LOWER BRULE QUADRANGLE SOUTH DAKOTA 7.5-MINUTE SERIES



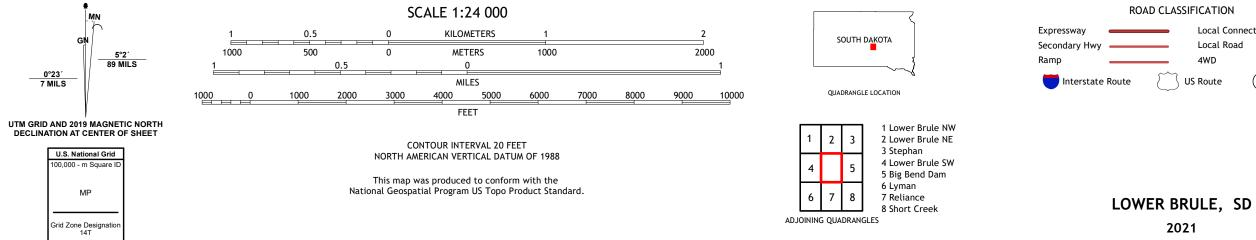


Produced by the United States Geological Survey North American Datum of 1983 (NAD83) World Geodetic System of 1984 (WGS84). Projection and 1 000-meter grid:Universal Transverse Mercator, Zone 14T This map is not a legal document. Boundaries may be generalized for this map scale. Private lands within government reservations may not be shown. Obtain permission before entering private lands.

Imagery......NAIP, August 2020 - August 2020 Roads......U.S. Census Bureau, 2017 Names......GNIS, 1980 - 2020 Hydrography......GNIS, 1980 - 2020 Hydrography......National Hydrography Dataset, 2006 - 2019 Contours.....National Elevation Dataset, 2007 Boundaries.....Multiple sources; see metadata file 2019 - 2021 Public Land Survey System.....BLM, 2017 Wetlands......BLM, 2017

GN

0°23′ 7 MILS



ROAD CLASSIFICATION Local Connector _____ Local Road _____ 4WD _____ US Route State Route

2021

