
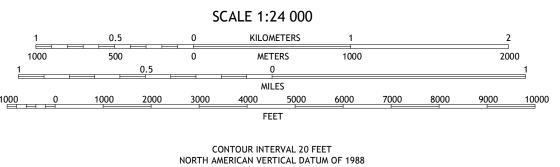


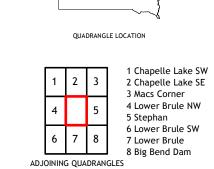
Produced by the United States Geological Survey



Grid Zone Designatio 14T



This map was produced to conform with the National Geospatial Program US Topo Product Standard, 2011. A metadata file associated with this product is draft version 0.6.18



SOUTH DAKOTA