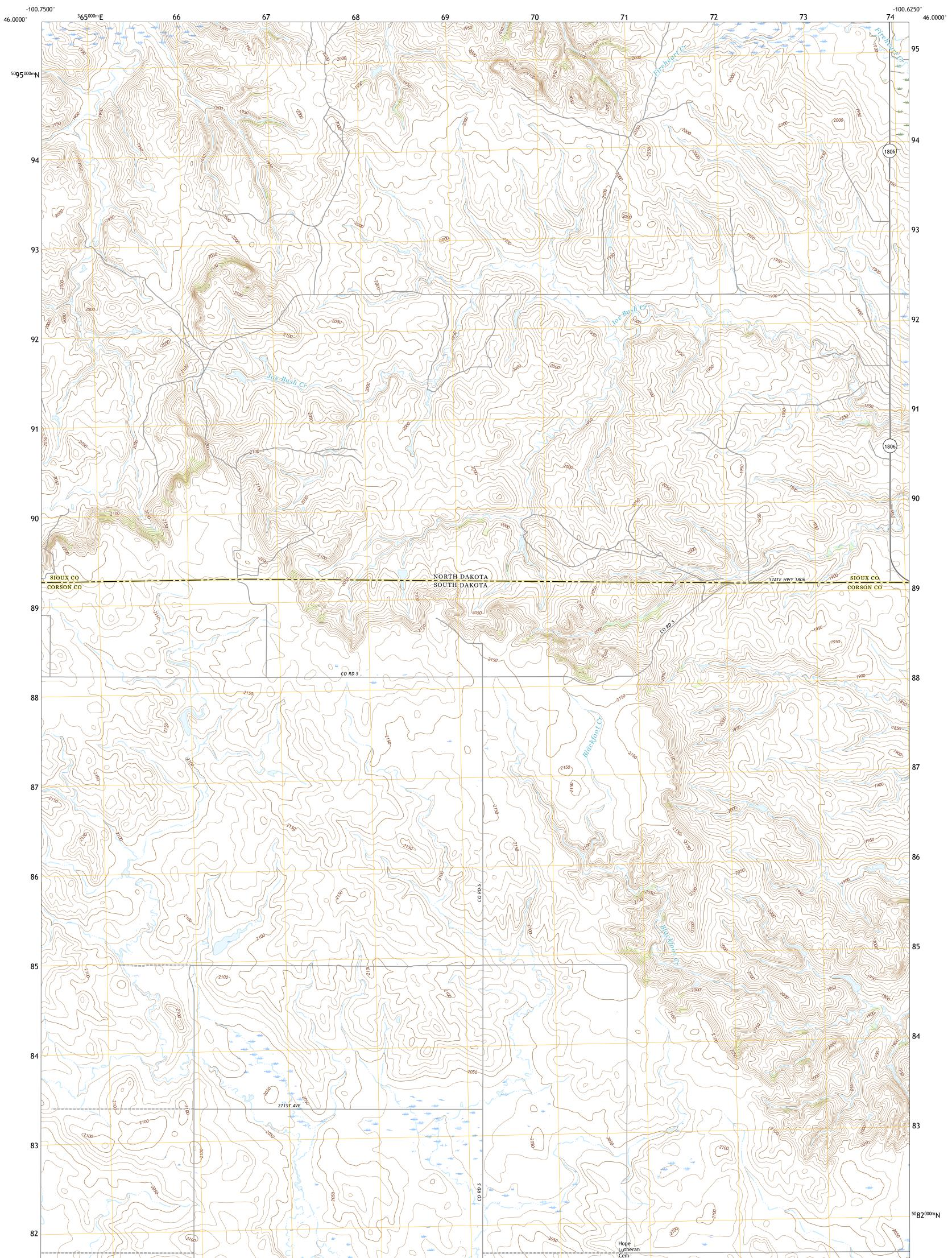





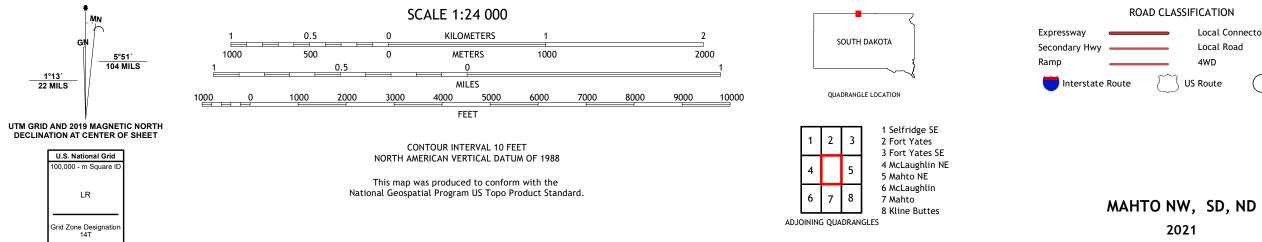
MAHTO NW QUADRANGLE SOUTH DAKOTA - NORTH DAKOTA 7.5-MINUTE SERIES





**Produced by the United States Geological Survey** North American Datum of 1983 (NAD83) World Geodetic System of 1984 (WGS84). Projection and 1 000-meter grid:Universal Transverse Mercator, Zone 14T This map is not a legal document. Boundaries may be generalized for this map scale. Private lands within government reservations may not be shown. Obtain permission before entering private lands.

Imagery......NAIP, August 2020 - August 2020 Roads.......U.S. Census Bureau, 2016 - 2017 Names.......GNIS, 2015 - 2016 Hydrography.....National Hydrography Dataset, 2005 - 2019 Contours.....National Elevation Dataset, 2007 Boundaries......Multiple sources; see metadata file 2019 - 2021 Public Land Survey System......BLM, 2017 - 2018 Public Land Survey System..... Wetlands.....FWS National Wetlands Inventory 1979





2021

