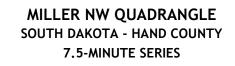
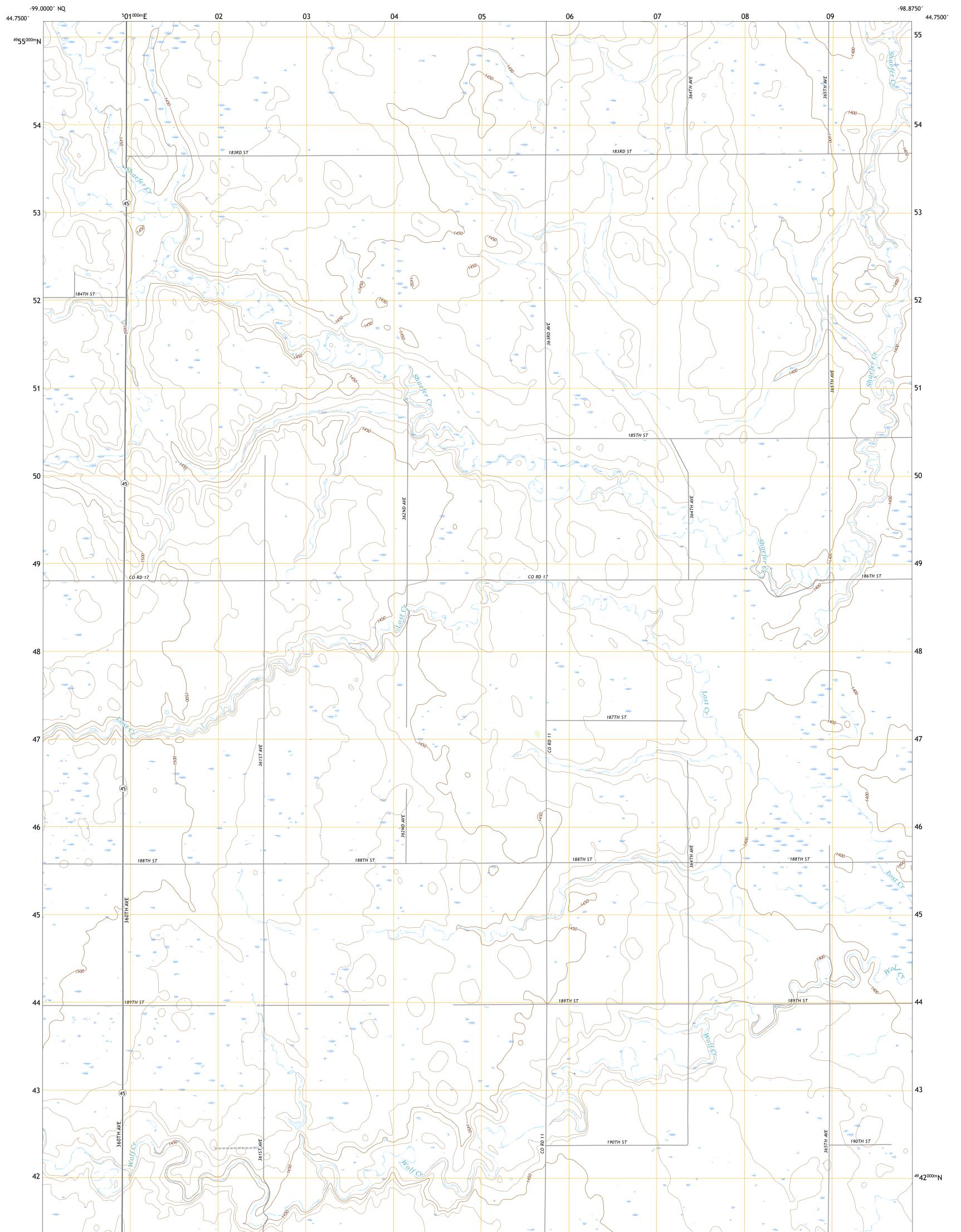



U.S. GEOLOGICAL SURVEY

The National Map US Topo

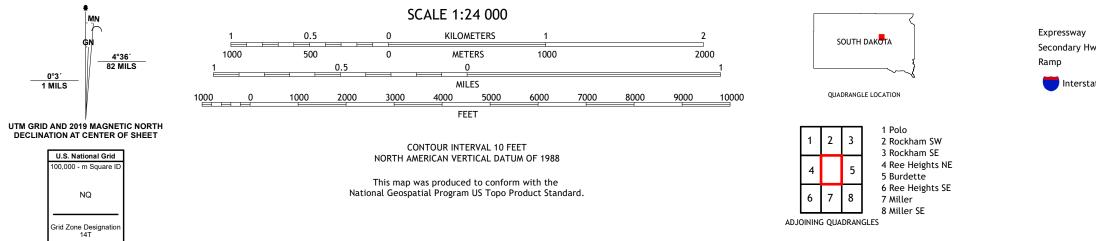







Produced by the United States Geological Survey North American Datum of 1983 (NAD83) World Geodetic System of 1984 (WGS84). Projection and 1 000-meter grid:Universal Transverse Mercator, Zone 14T This map is not a legal document. Boundaries may be generalized for this map scale. Private lands within government reservations may not be shown. Obtain permission before entering private lands.

Imagery..... Roads..... Names.....NAIP, August 2020 - September 2020 U.S. Census Bureau, 2017GNIS, Not Available





MILLER NW, SD

2021

