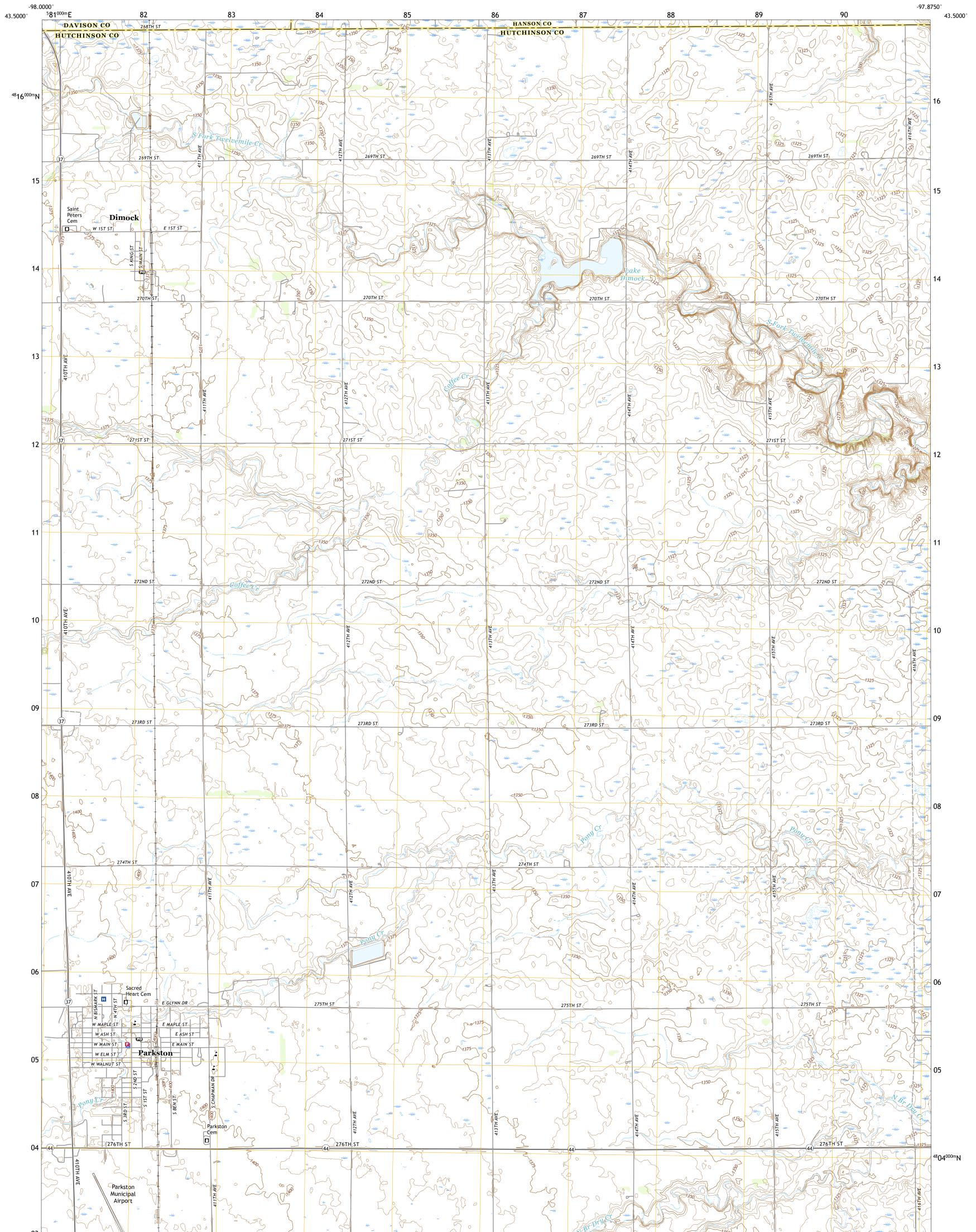
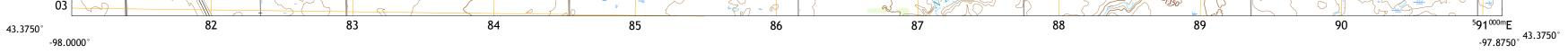


U.S. DEPARTMENT OF THE INTERIOR U.S. GEOLOGICAL SURVEY



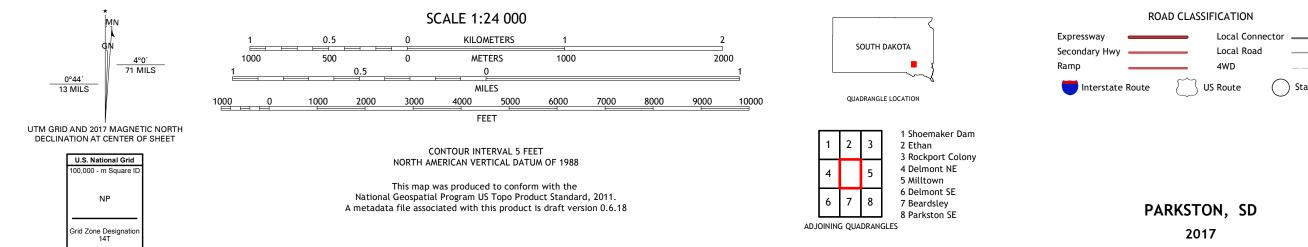
PARKSTON QUADRANGLE SOUTH DAKOTA 7.5-MINUTE SERIES





Produced by the United States Geological Survey North American Datum of 1983 (NAD83) World Geodetic System of 1984 (WGS84). Projection and 1 000-meter grid:Universal Transverse Mercator, Zone 14T This map is not a legal document. Boundaries may be generalized for this map scale. Private lands within government reservations may not be shown. Obtain permission before entering private lands.

Imagery.... Roads..... Names.....NAIP, September 2016 - October 2016 U.S. Census Bureau, 2017GNIS, 1980 - 2017National Hydrography Dataset, 2017National Elevation Dataset, 2014National Elevation Dataset, 2014Multiple sources; see metadata file 2014 - 2016 Survey System.....BLM, 2017 Hydrography..... Hydrography..... Contours.....Multiple sources; Boundaries.....Multiple sources; Public Land Survey System..... Wotlands.....FWS Natio National Wetlands Inventory 1983



NSN. 7 6 4 3 0 1 6 3 9 3 5 8 2 NGA REF NO. US GS X 2 4 K 3 4 2 7 3

State Route