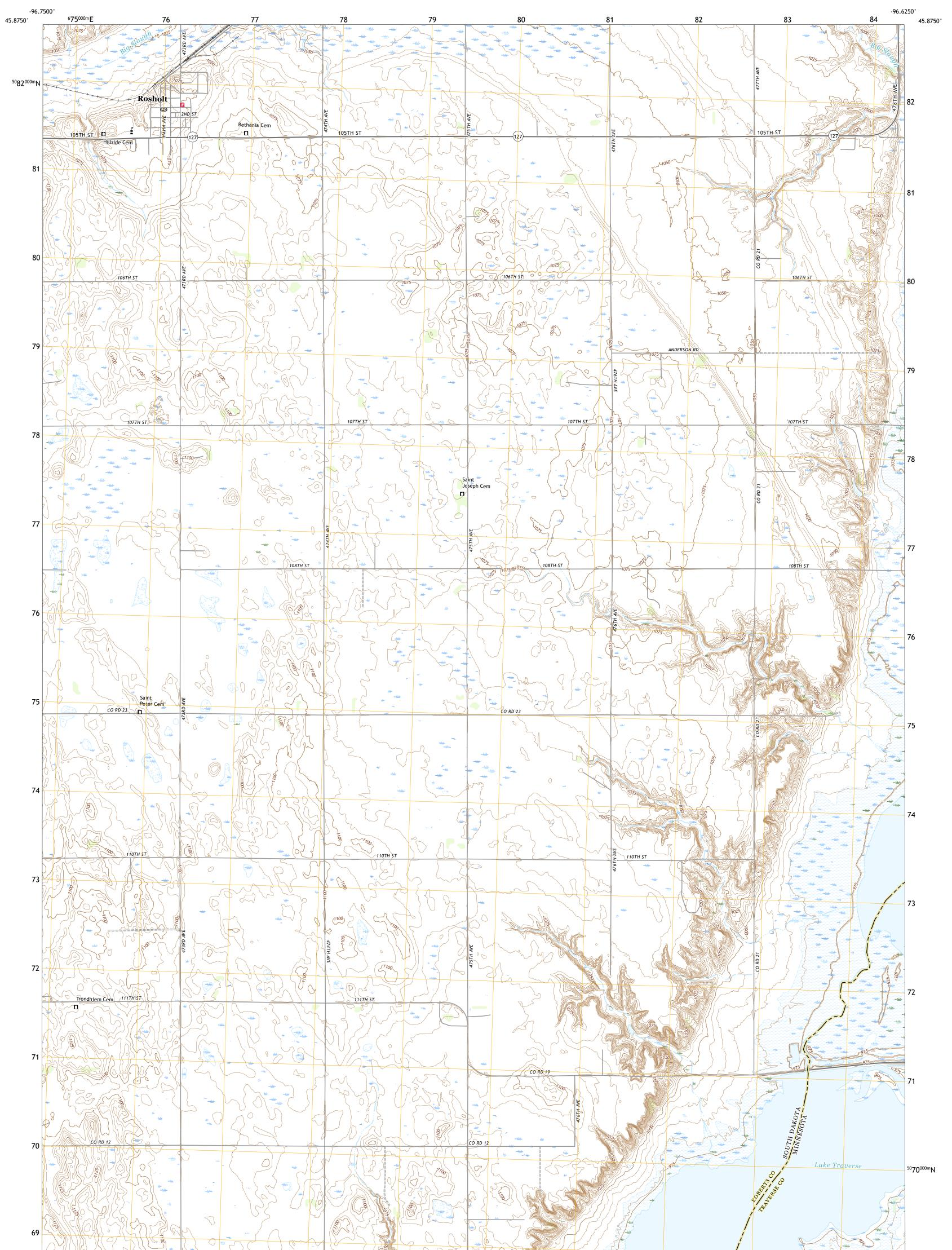
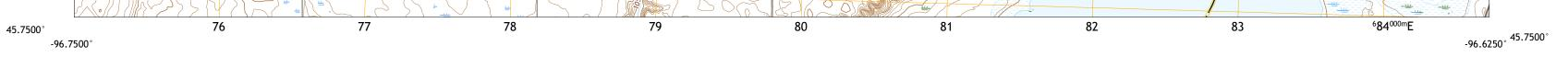


U.S. DEPARTMENT OF THE INTERIOR U.S. GEOLOGICAL SURVEY



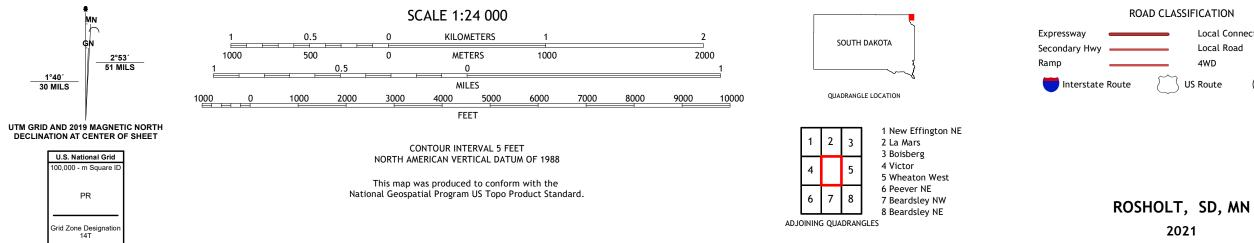
ROSHOLT QUADRANGLE SOUTH DAKOTA - MINNESOTA 7.5-MINUTE SERIES





Produced by the United States Geological Survey North American Datum of 1983 (NAD83) World Geodetic System of 1984 (WGS84). Projection and 1 000-meter grid:Universal Transverse Mercator, Zone 14T This map is not a legal document. Boundaries may be generalized for this map scale. Private lands within government reservations may not be shown. Obtain permission before entering private lands.

Imagery......NAIP, August 2017 - August 2020 Roads......U.S. Census Bureau, 2016 - 2017 Names......GNIS, 1980 - 2020 Hydrography......GNIS, 1980 - 2020 Hydrography......Rational Hydrography Dataset, 2004 - 2018 Contours.....National Elevation Dataset, 2011 Boundaries......Multiple sources; see metadata file 2019 - 2021 Public Land Survey System.......BLM, 2017 - 2017 Wetlands......FWS National Wetlands Inventory 1984 - 1984



ROAD CLASSIFICATION Local Connector Local Road ____ 4WD US Route State Route

