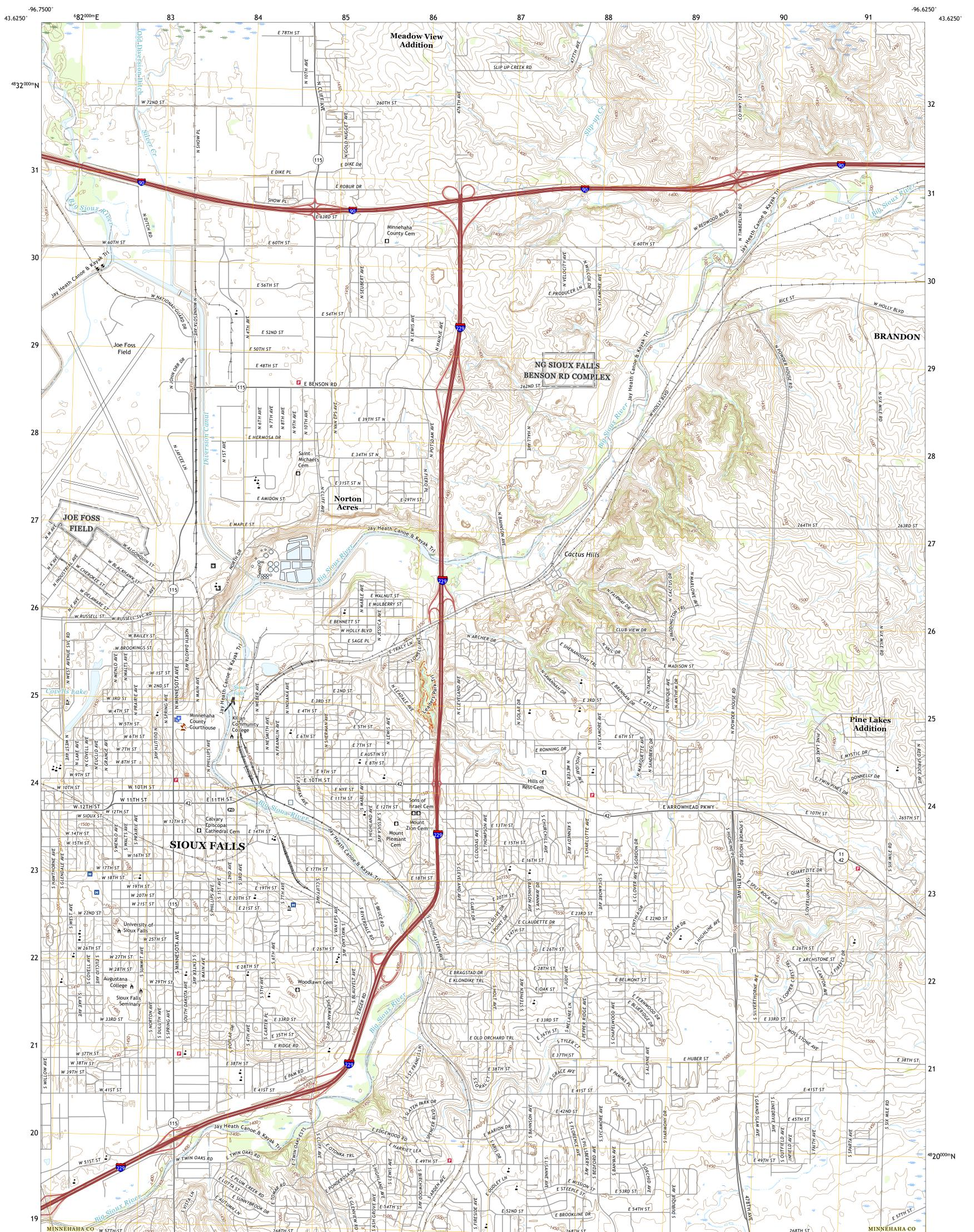
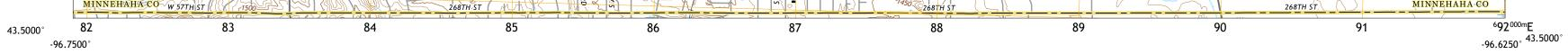


U.S. DEPARTMENT OF THE INTERIOR U.S. GEOLOGICAL SURVEY



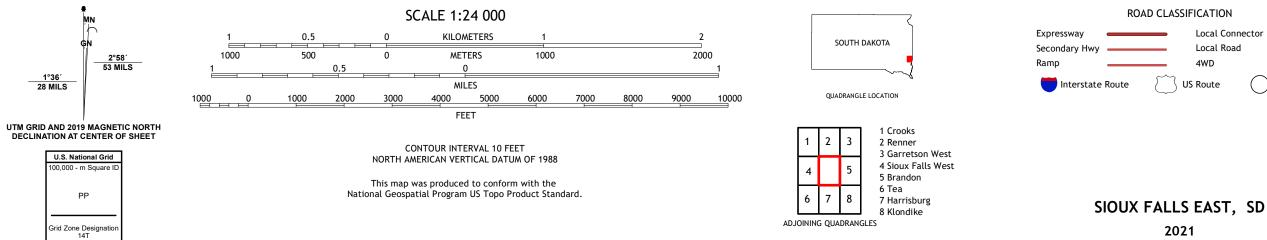
SIOUX FALLS EAST QUADRANGLE SOUTH DAKOTA 7.5-MINUTE SERIES





Produced by the United States Geological Survey North American Datum of 1983 (NAD83) World Geodetic System of 1984 (WGS84). Projection and 1 000-meter grid: Universal Transverse Mercator, Zone 14T This map is not a legal document. Boundaries may be generalized for this map scale. Private lands within government reservations may not be shown. Obtain permission before entering private lands.

...NAIP, August 2020 - September 2020 Imagery.... U.S. Census Bureau, 2017GNIS, 1980 - 2020 Roads.. Names.... ...National Hydrography Dataset, 2004 - 2018 Hydrography.....





2021

