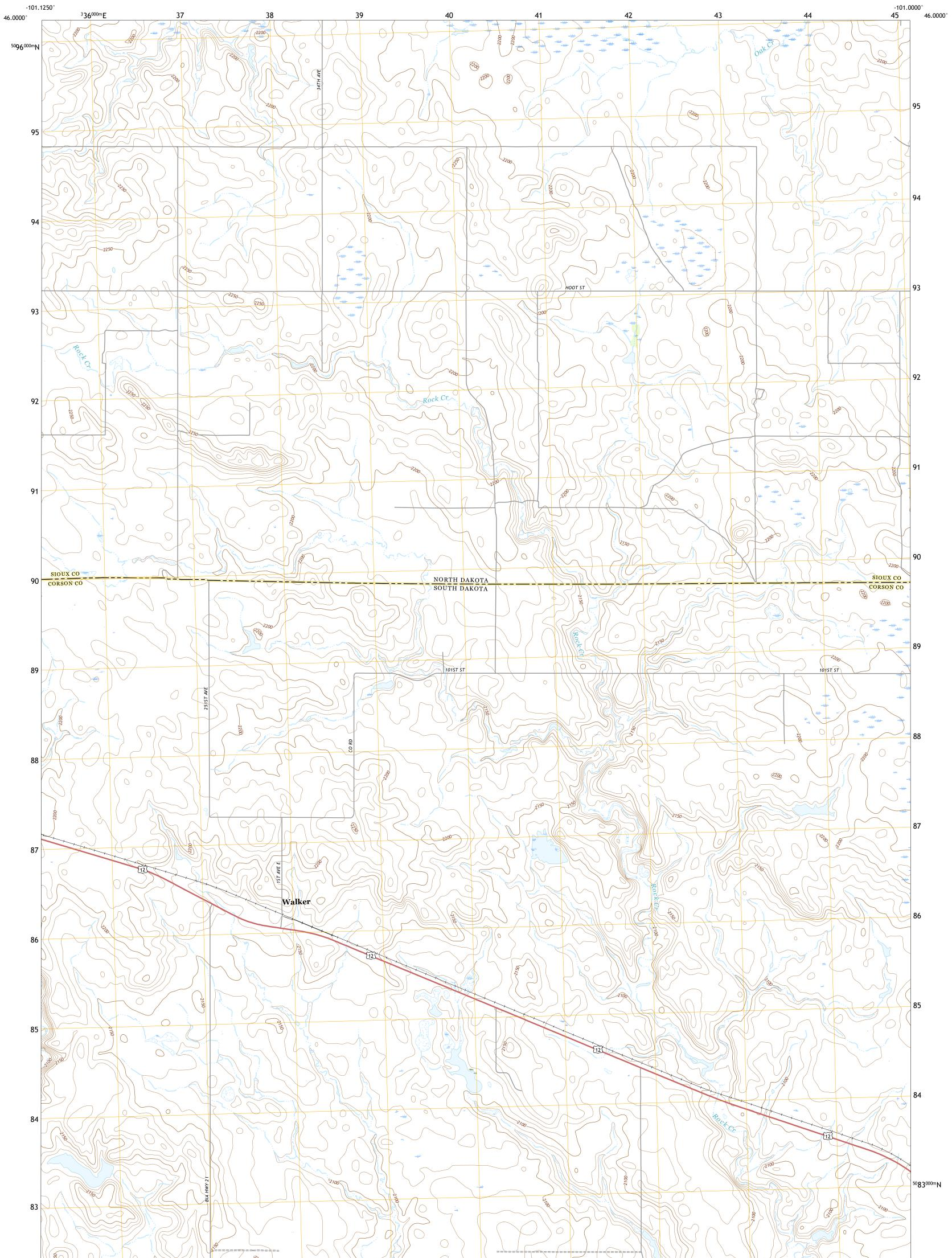
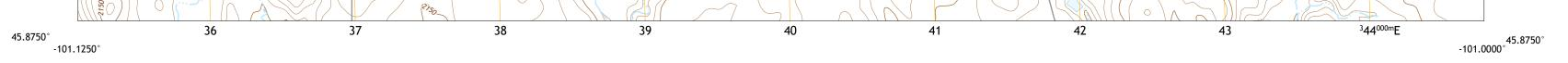


U.S. GEOLOGICAL SURVEY


WALKER QUADRANGLE SOUTH DAKOTA - NORTH DAKOTA 7.5-MINUTE SERIES





Produced by the United States Geological Survey North American Datum of 1983 (NAD83) World Geodetic System of 1984 (WGS84). Projection and 1 000-meter grid:Universal Transverse Mercator, Zone 14T This map is not a legal document. Boundaries may be generalized for this map scale. Private lands within government reservations may not be shown. Obtain permission before entering private lands.

Imagery......NAIP, July 2020 - July 2020 Roads......GNIS, 1980 - 2017 Names......GNIS, 1980 - 2019 Hydrography......GNIS, 1980 - 2019 Contours.....National Hydrography Dataset, 2005 - 2019 Contours.....National Elevation Dataset, 2007 Boundaries.....Multiple sources; see metadata file 2019 - 2021 Public Land Survey System......BLM, 2017 - 2018 Wetlands.....FWS National Wetlands Inventory 1979 - 1986





\_\_\_\_

State Route