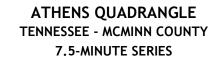
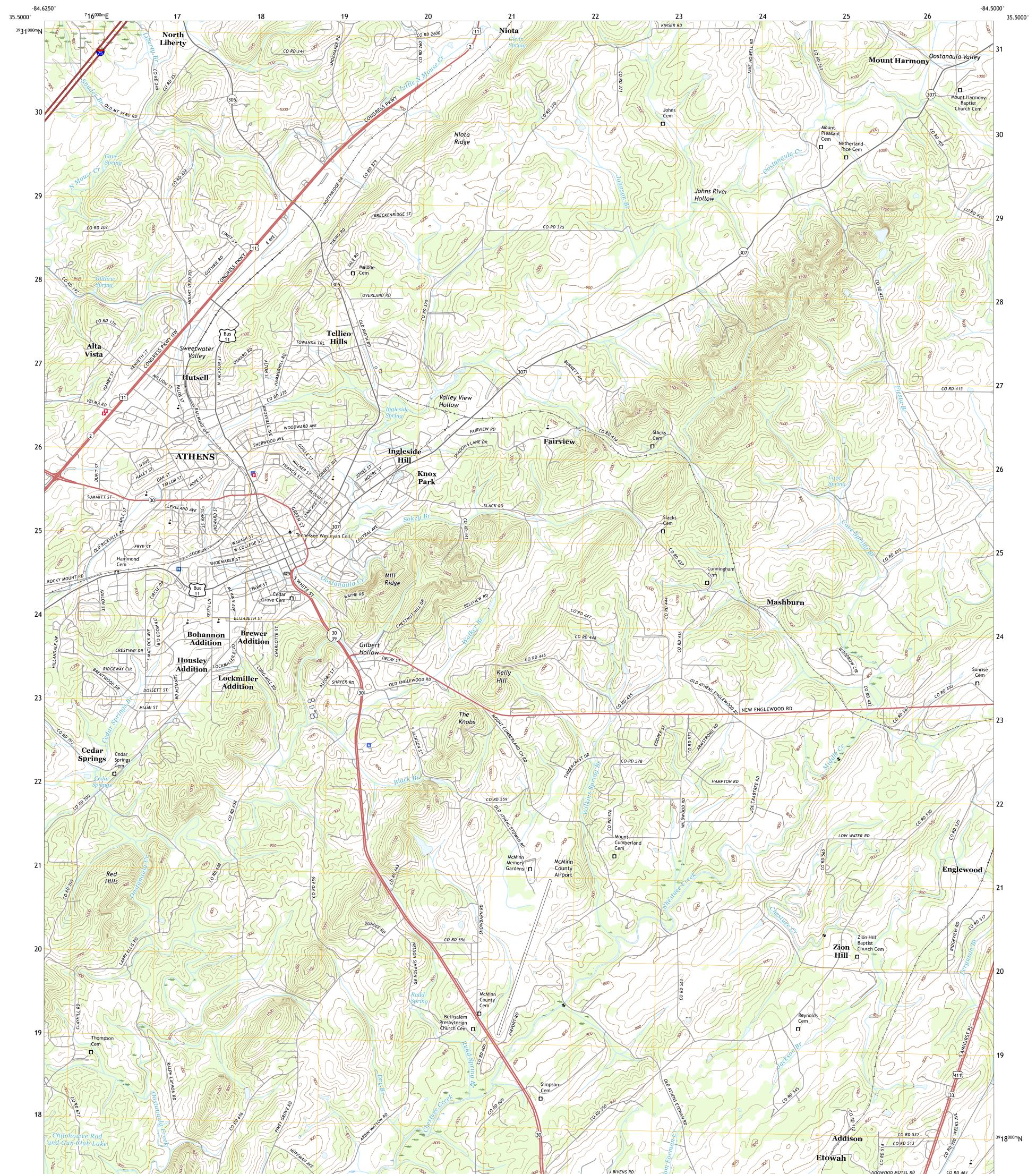


U.S. DEPARTMENT OF THE INTERIOR U.S. GEOLOGICAL SURVEY










Produced by the United States Geological Survey North American Datum of 1983 (NAD83) World Geodetic System of 1984 (WGS84). Projection and 1 000-meter grid: Universal Transverse Mercator, Zone 16S This map is not a legal document. Boundaries may be generalized for this map scale. Private lands within government reservations may not be shown. Obtain permission before entering private lands.

.....NAIP, August 2016 - October 2016 U.S. Census Bureau, 2016 - 2019GNIS, 1980 - 2017 Imagery... Roads..... Names....National Hydrography Dataset, 2005National Elevation Dataset, 2001 - 2017Multiple sources; see metadata file 2017 - 2018 Hydrography..... Contours.. Boundaries... ..FWS National Wetlands Inventory 1981 - 1984 Wetlands...



NSN. 7 6 4 3 0 1 6 3 9 4 0 7 4 NGA REF NO. US GS X 2 4 K 1 7 4 8

State Route