


693000mE


-84.8750° 35.2500°



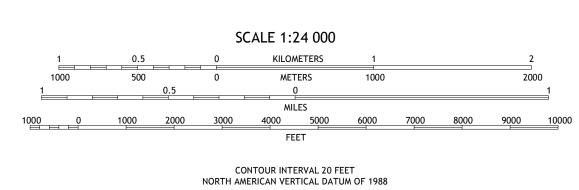
82

-85.0000°

35.2500°



Grid Zone Designation 16S



This map was produced to conform with the National Geospatial Program US Topo Product Standard, 2011.

A metadata file associated with this product is draft version 0.6.18

