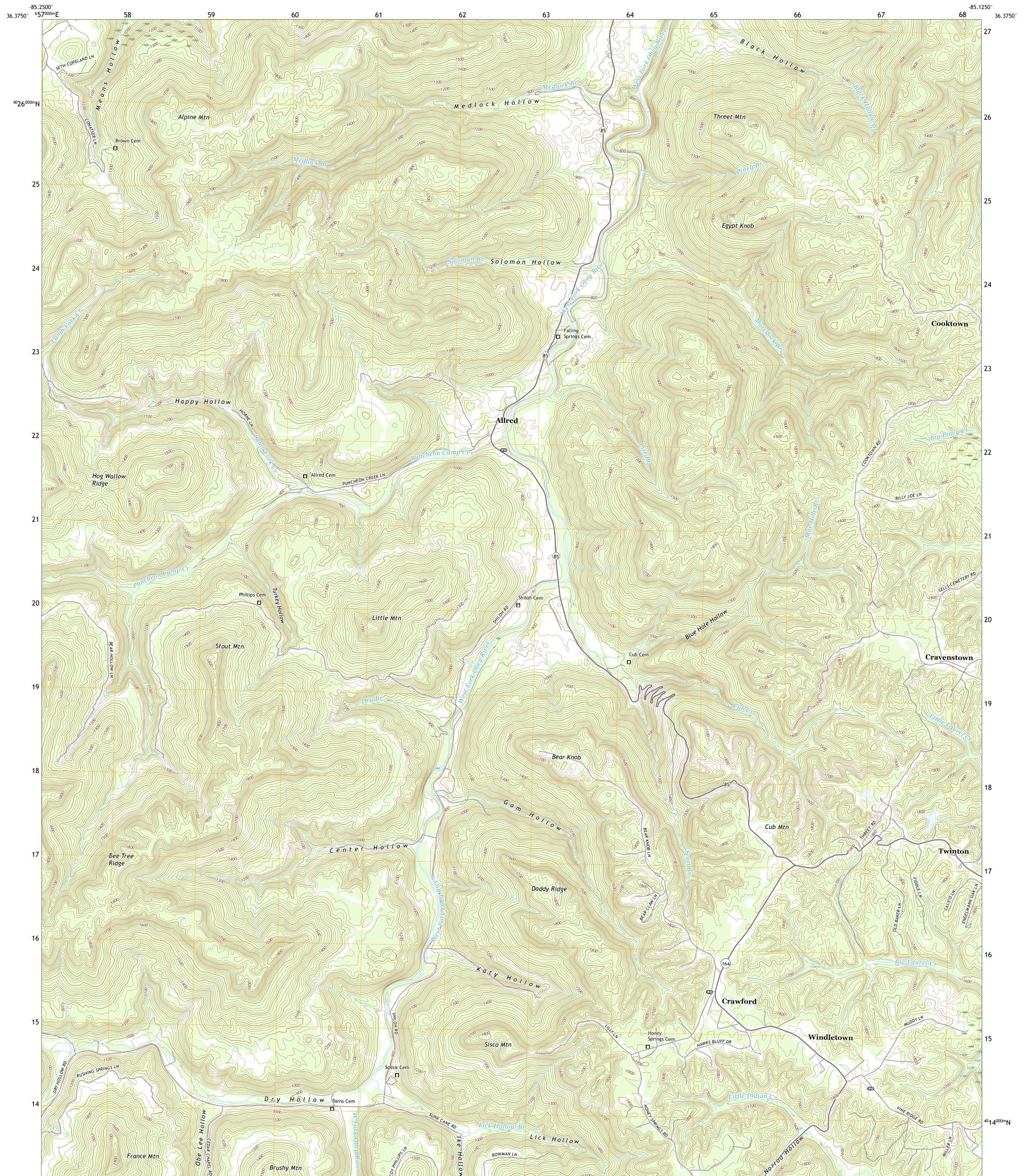



U.S. DEPARTMENT OF THE INTERIOR U.S. GEOLOGICAL SURVEY



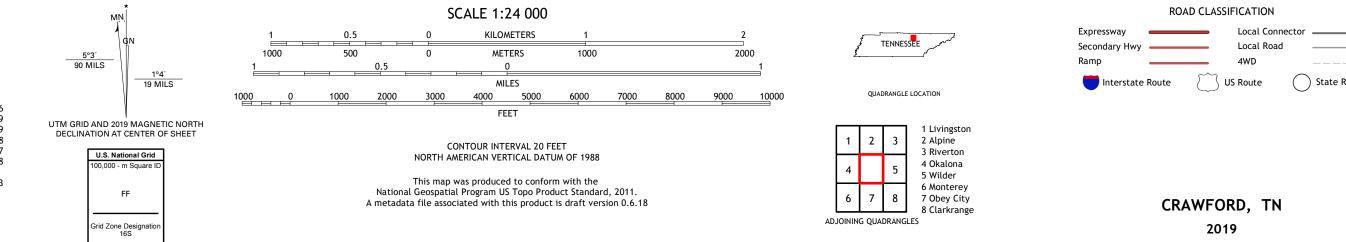
CRAWFORD QUADRANGLE TENNESSEE - OVERTON COUNTY 7.5-MINUTE SERIES





Produced by the United States Geological Survey North American Datum of 1983 (NAD83) World Geodetic System of 1984 (WGS84). Projection and 1 000-meter grid:Universal Transverse Mercator, Zone 165 This map is not a legal document. Boundaries may be generalized for this map scale. Private lands within government reservations may not be shown. Obtain permission before entering private lands.

Imagery.... Roads..... Names.....NAIP, August 2016 - October 2016 U.S. Census Bureau, 2016 - 2019GNIS, 1980 - 2019National Hydrography Dataset, 2002 - 2018National Elevation Dataset, 1999 - 2017Multiple sources; see metadata file 2017 - 2018 Hydrography..... Contours.. Boundaries... ..FWS National Wetlands Inventory 1981 - 1983 Wetlands...



NSN. 7 6 4 3 0 1 6 3 9 4 2 0 2 NGA REF NO. US GS X 2 4 K 1 0 6 2 3

State Route