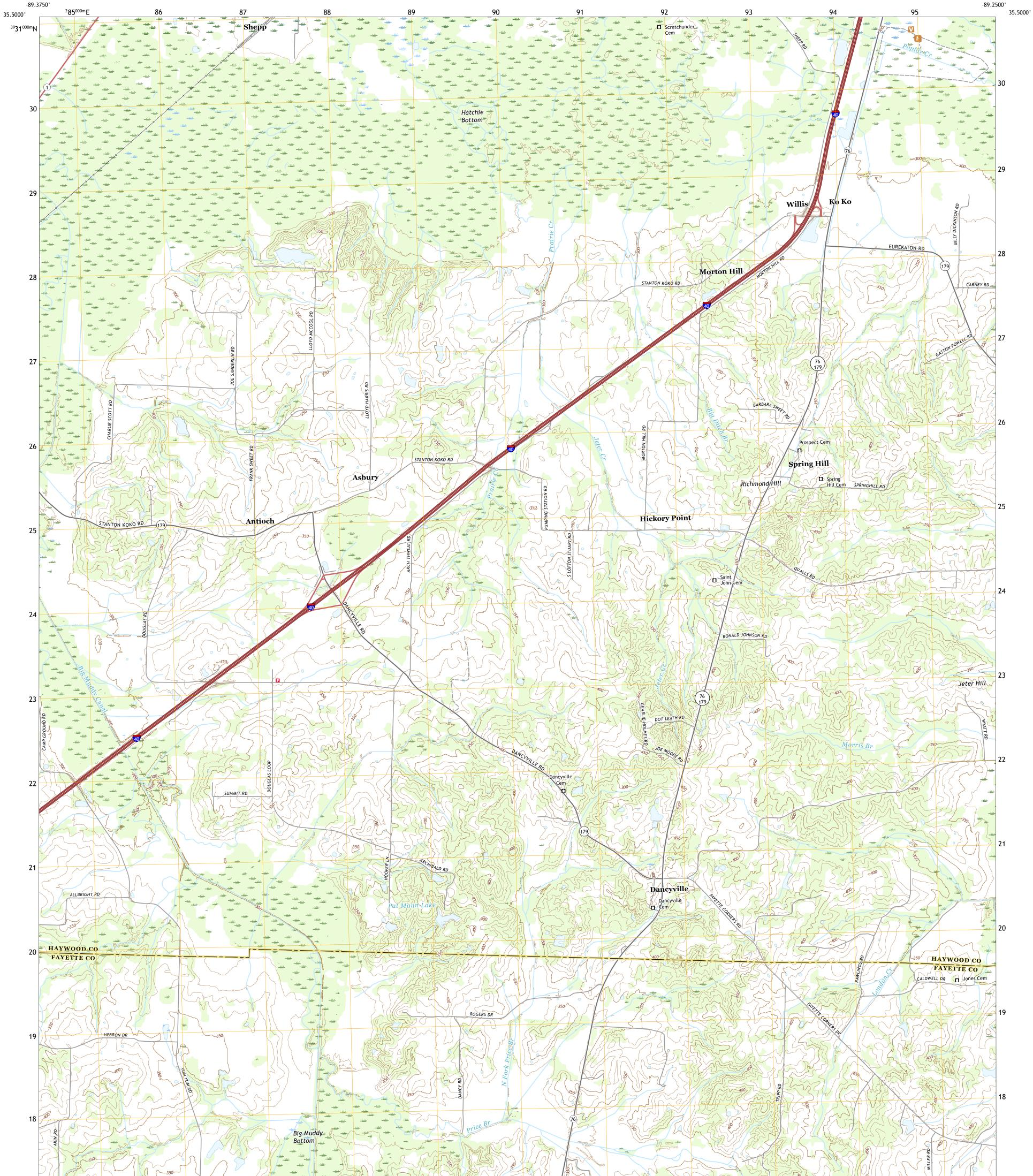
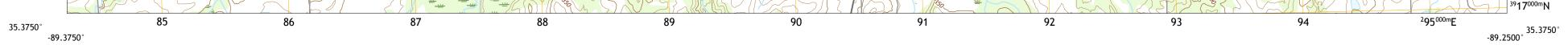


## U.S. DEPARTMENT OF THE INTERIOR U.S. GEOLOGICAL SURVEY



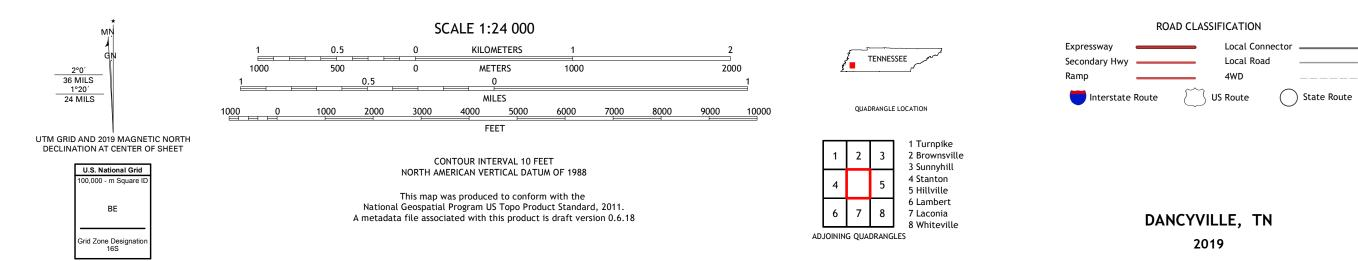
DANCYVILLE QUADRANGLE TENNESSEE 7.5-MINUTE SERIES





Produced by the United States Geological Survey North American Datum of 1983 (NAD83) World Geodetic System of 1984 (WGS84). Projection and 1 000-meter grid:Universal Transverse Mercator, Zone 16S This map is not a legal document. Boundaries may be generalized for this map scale. Private lands within government reservations may not be shown. Obtain permission before entering private lands.

Imagery......NAIP, June 2016 - October 2016 Roads.....U.S. Census Bureau, 2016 Names......GNIS, 1980 - 2016 Hydrography.....National Hydrography Dataset, 1899 - 2018 Contours.....National Elevation Dataset, 2017 Boundaries.....Multiple sources; see metadata file 2017 - 2018 Wetlands.....FWS National Wetlands Inventory 1980 - 1981



## NSN. 7 6 4 3 0 1 6 3 9 4 2 1 2 NGA REF NO. US GSX24 K 1 1 3 0 2