

This map is not a legal document. Boundaries may be

entering private lands.


Hydrography.....

Imagery.... Roads.....

Names....

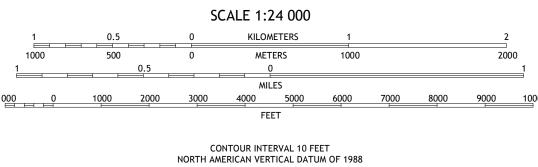
Boundaries...

Wetlands...



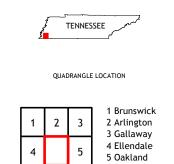
BD

Grid Zone Designation



This map was produced to conform with the National Geospatial Program US Topo Product Standard, 2011.

A metadata file associated with this product is draft version 0.6.18



ADJOINING QUADRANGLES

6 Germantown 7 Collierville

8 Rossville

