


North American Datum of 1983 (NAD83) World Geodetic System of 1984 (WGS84). Projection and 1 000-meter grid:Universal Transverse Mercator, Zone 16S

Imagery.... Roads..... Names.....

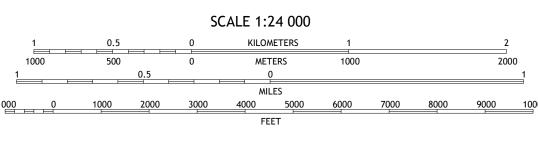
Boundaries...

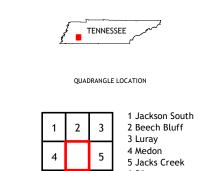
Wetlands...



CE

Grid Zone Designation





ADJOINING QUADRANGLES

6 Silerton 7 Masseyville

8 Mount Peter

