



Produced by the United States Geological Survey

North American Datum of 1983 (NAD83) World Geodetic System of 1984 (WGS84). Projection and

1 000-meter grid:Universal Transverse Mercator, Zone 16S

generalized for this map scale. Private lands within government reservations may not be shown. Obtain permission before

This map is not a legal document. Boundaries may be

entering private lands.


Hydrography.....

Imagery... Roads....

Names....

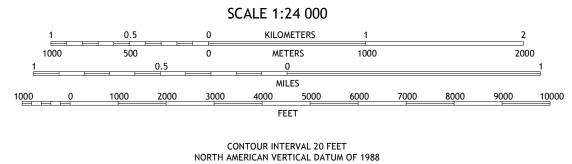
Boundaries...

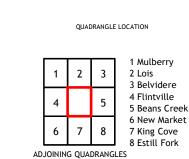
Wetlands...



ED

Grid Zone Designation 16S





TENNESSEE

