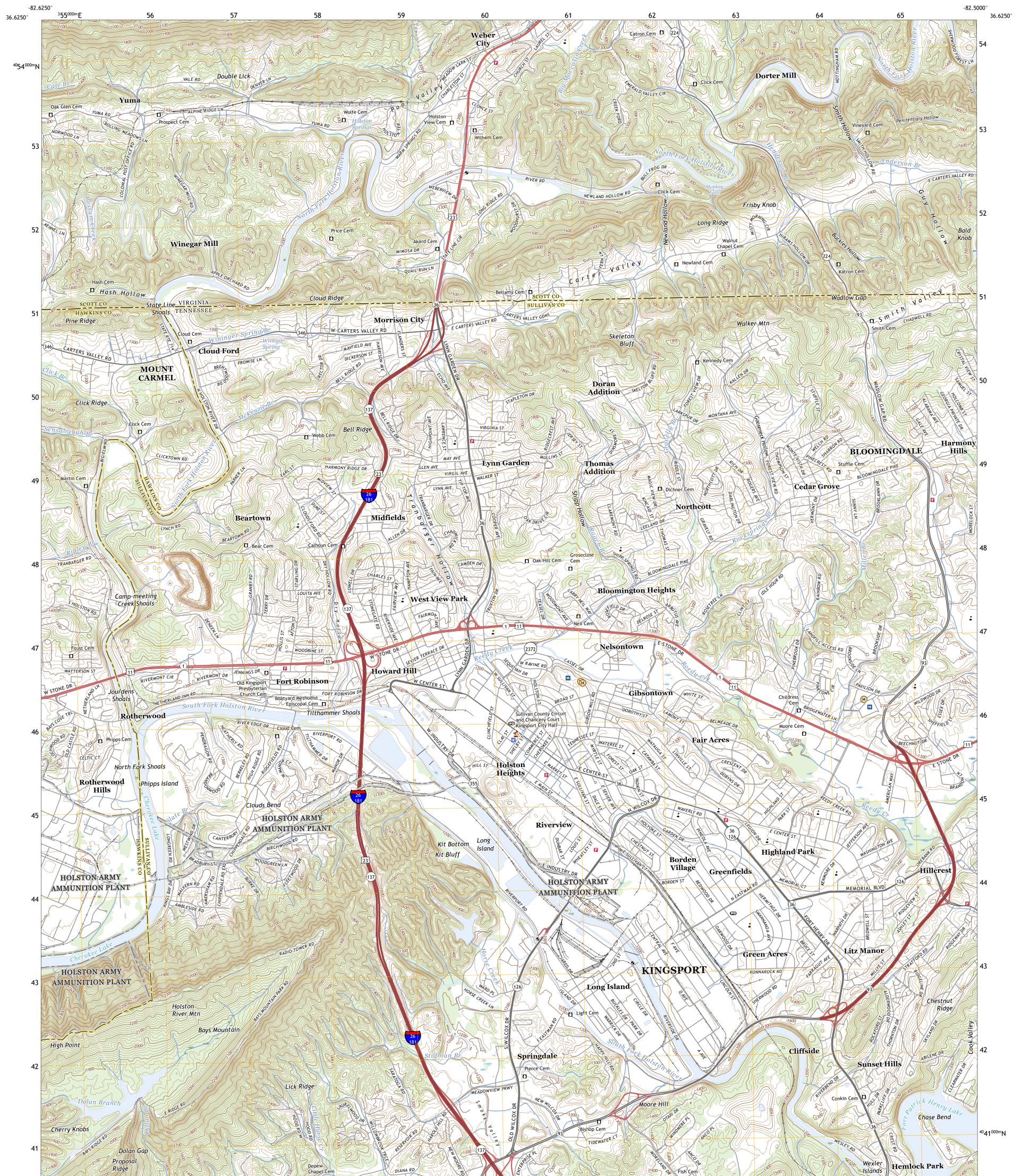
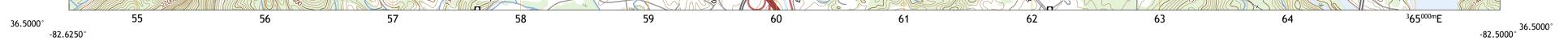




KINGSPORT QUADRANGLE **TENNESSEE - VIRGINIA** 7.5-MINUTE SERIES





Produced by the United States Geological Survey North American Datum of 1983 (NAD83) World Geodetic System of 1984 (WGS84). Projection and 1 000-meter grid: Universal Transverse Mercator, Zone 17S This map is not a legal document. Boundaries may be generalized for this map scale. Private lands within government reservations may not be shown. Obtain permission before entering private lands.

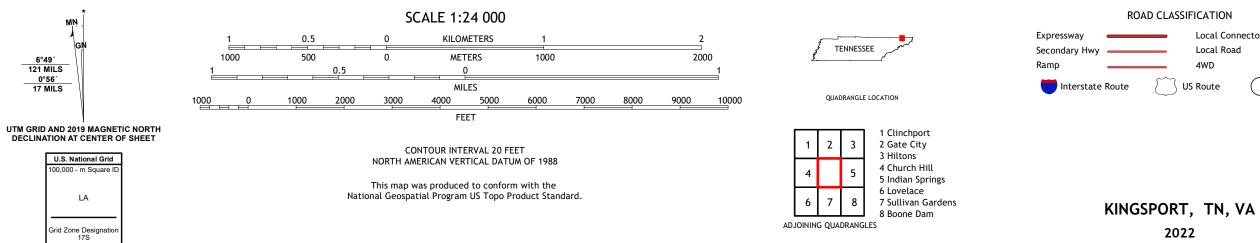
Imagery... Roads..... ...NAIP, April 2016 - October 2018 Names.... Hydrography..... ..National Hydrography Dataset, 2002 - 2021 ....National Elevation Dataset, 2018 ...Multiple sources; see metadata file 2019 - 2021 Contours.. Boundaries... ..FWS National Wetlands Inventory 1983 - 2001 Wetlands..

MN

LA

6°49′ 121 MILS

0°56′ 17 MILS





2022

