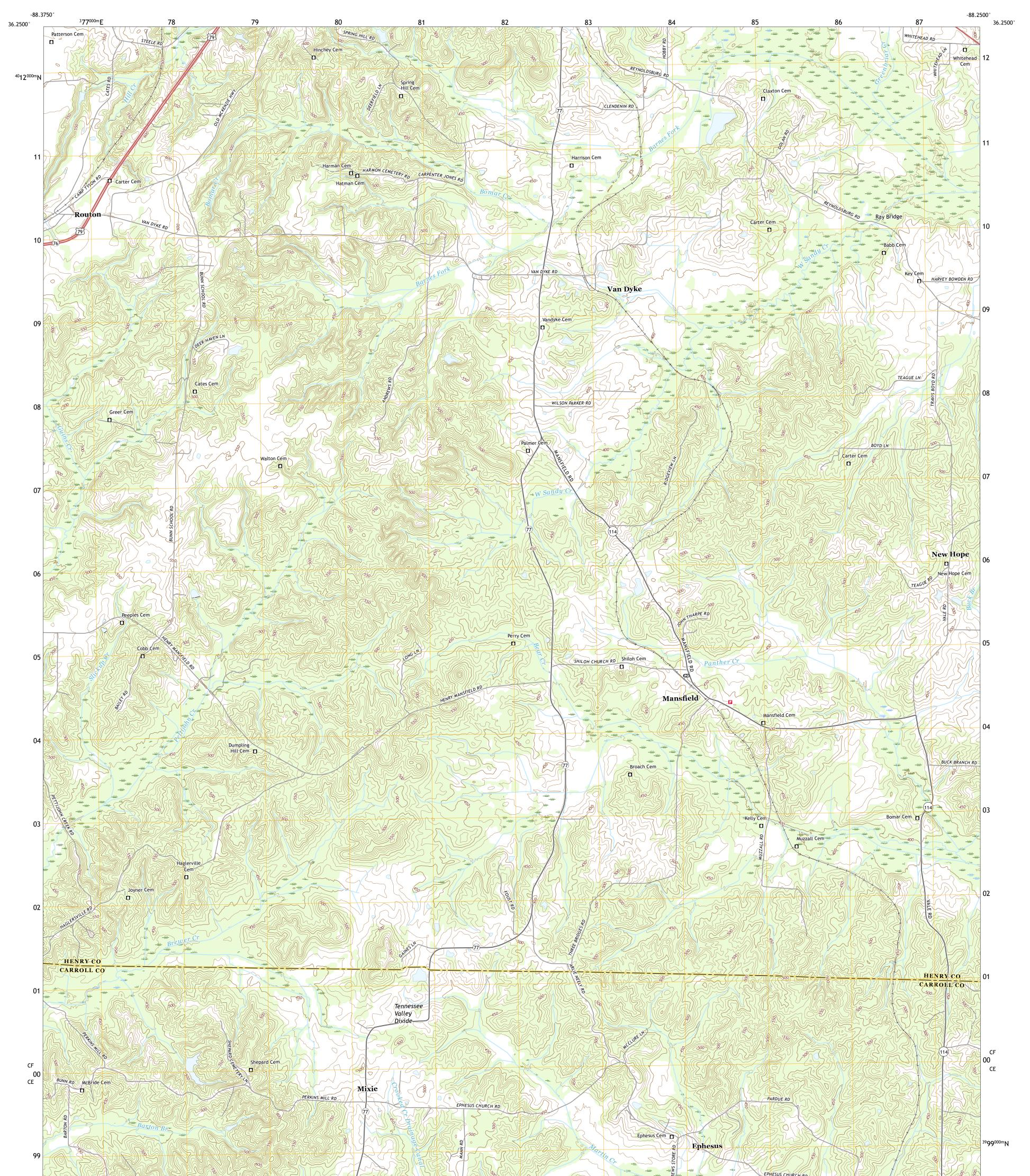
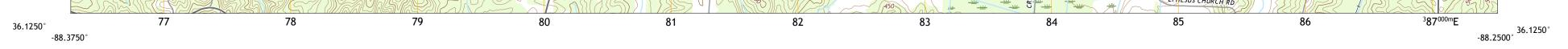


U.S. DEPARTMENT OF THE INTERIOR U.S. GEOLOGICAL SURVEY



MANSFIELD QUADRANGLE TENNESSEE 7.5-MINUTE SERIES





Produced by the United States Geological Survey North American Datum of 1983 (NAD83) World Geodetic System of 1984 (WGS84). Projection and 1 000-meter grid:Universal Transverse Mercator, Zone 16S This map is not a legal document. Boundaries may be generalized for this map scale. Private lands within government reservations may not be shown. Obtain permission before entering private lands.

 Imagery.......NAIP, June 2016 - October 2016

 Roads......U.S.
 Census

 Bureau,
 2016

 Names......GNIS, 1980 - 2016

 Hydrography......Bational
 Hydrography Dataset,

 National
 Elevation

 Dataset,
 2018

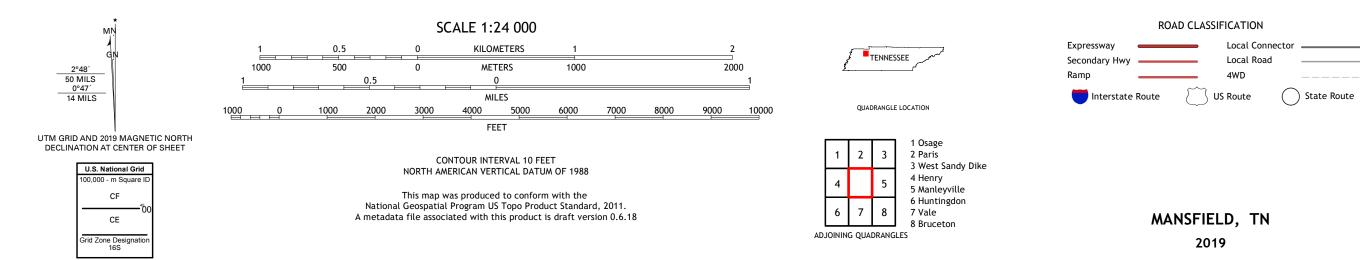
 Contours......Nultiple
 sources;

 See
 metadata

 FWS
 National

 Wetlands
 Inventory

 1981



NSN. 7643016324K27528