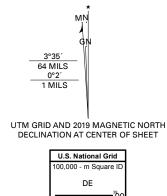


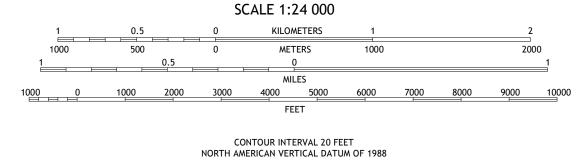


Produced by the United States Geological Survey



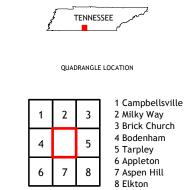
DD

Grid Zone Designation 16S



This map was produced to conform with the National Geospatial Program US Topo Product Standard, 2011.

A metadata file associated with this product is draft version 0.6.18



ADJOINING QUADRANGLES

ROAD CLASSIFICATION

US Route

Local Road

State Route

4WD

Secondary Hwy

Interstate Route