

Produced by the United States Geological Survey

generalized for this map scale. Private lands within government reservations may not be shown. Obtain permission before

North American Datum of 1983 (NAD83) World Geodetic System of 1984 (WGS84). Projection and 1 000-meter grid:Universal Transverse Mercator, Zone 16S

This map is not a legal document. Boundaries may be

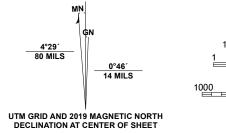
entering private lands.

Imagery.... Roads.....

Names..... Hydrography.....

Boundaries...

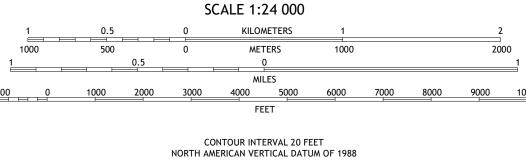
Wetlands...

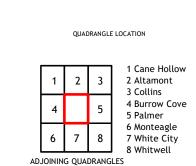


U.S. National Grid 100,000 - m Square ID

FE

Grid Zone Designation 16S





TENNESSEE

