
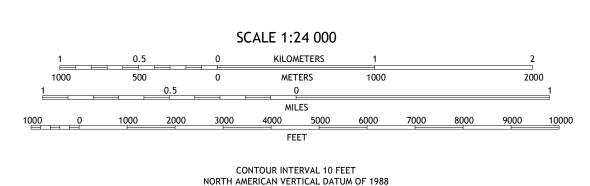


35.2500°

-86.2500°

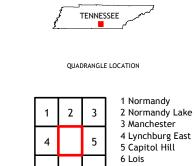


Grid Zone Designation 16S



This map was produced to conform with the National Geospatial Program US Topo Product Standard, 2011.

A metadata file associated with this product is draft version 0.6.18



ADJOINING QUADRANGLES

7 Belvidere

8 Winchester



⁵79^{000m}E

-86.1250° 35.2500°