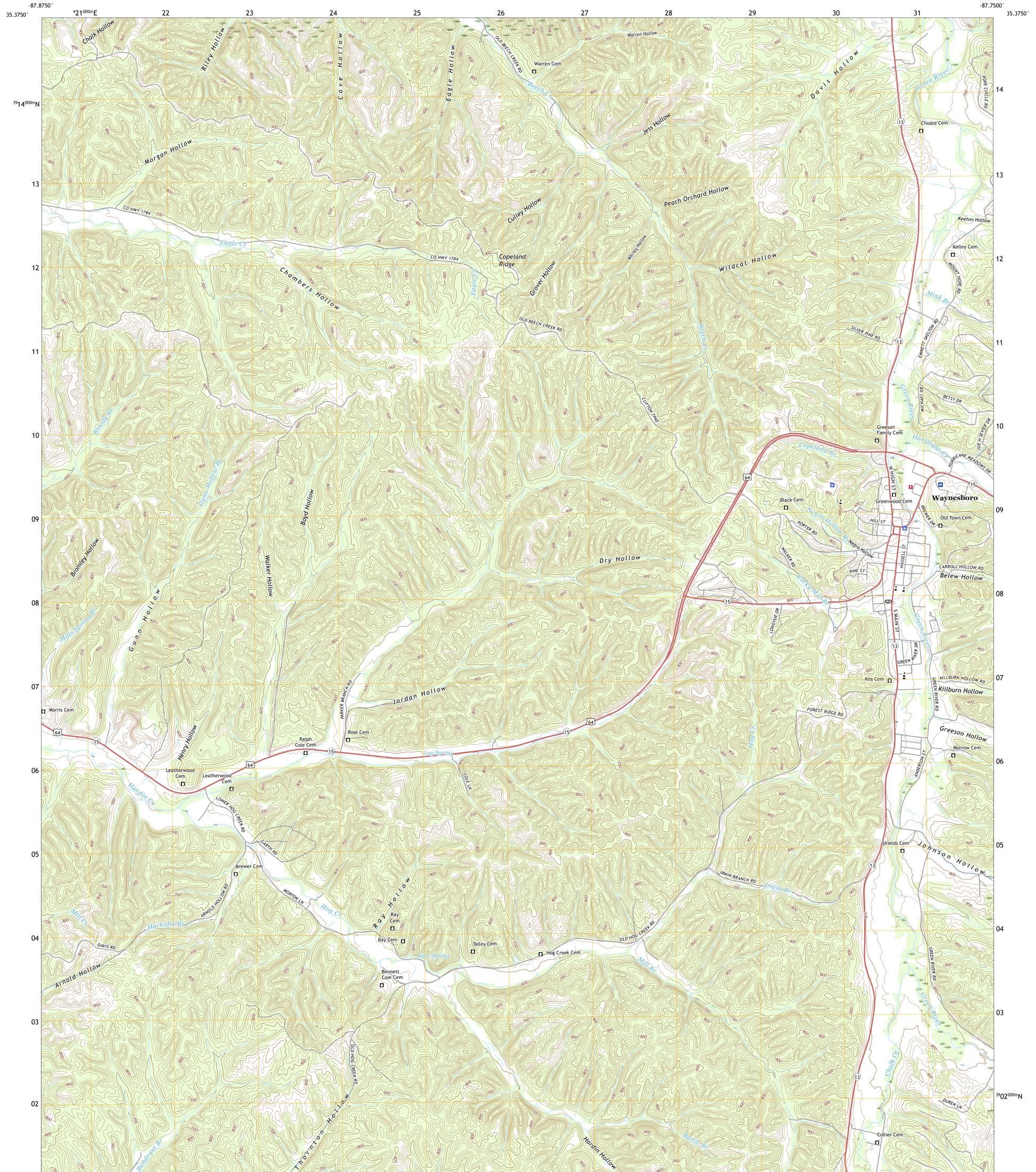
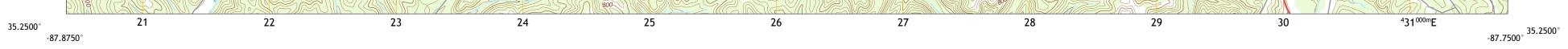


U.S. DEPARTMENT OF THE INTERIOR U.S. GEOLOGICAL SURVEY




WAYNESBORO QUADRANGLE TENNESSEE - WAYNE COUNTY 7.5-MINUTE SERIES





Produced by the United States Geological Survey North American Datum of 1983 (NAD83) World Geodetic System of 1984 (WGS84). Projection and 1 000-meter grid:Universal Transverse Mercator, Zone 16S This map is not a legal document. Boundaries may be generalized for this map scale. Private lands within government reservations may not be shown. Obtain permission before entering private lands.

.....NAIP, June 2016 - October 2016 U.S. Census Bureau, 2016 GNIS, 1980 - 2018Autional Hydrography Dataset, 2004 - 2017National Elevation Dataset, 2018Multiple sources; see metadata file 2017 - 2018 Imagery.... Roads..... Names..... Hydrography..... Contours.. Boundaries... ..FWS Wetlands 1981 Wetlands... National Inventory



NSN. 7643016394716 NGA REF NO. US GS X 24 K 47843

State Route