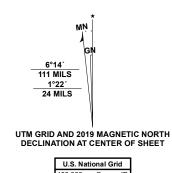


..FWS National Wetlands Inventory 1983 - 1984

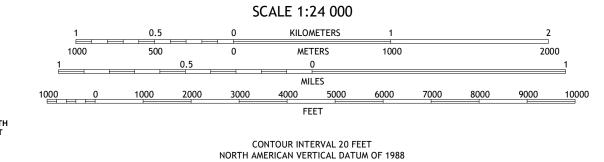
Produced by the United States Geological Survey

Wetlands...

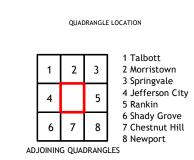


KA

KV Grid Zone Designation 17S



This map was produced to conform with the National Geospatial Program US Topo Product Standard.



TENNESSEE

Secondary Hwy -

Ramp