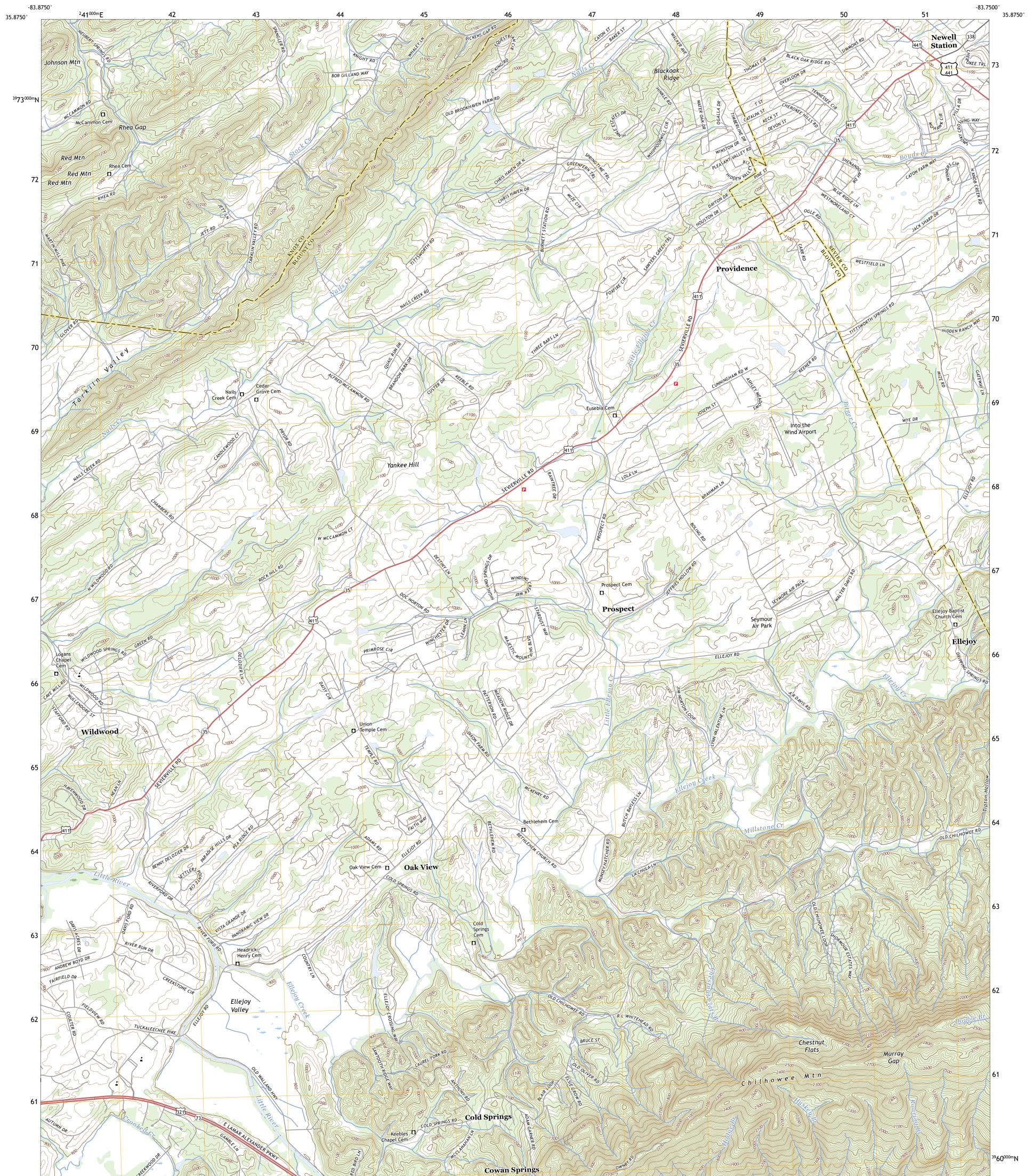



U.S. DEPARTMENT OF THE INTERIOR U.S. GEOLOGICAL SURVEY



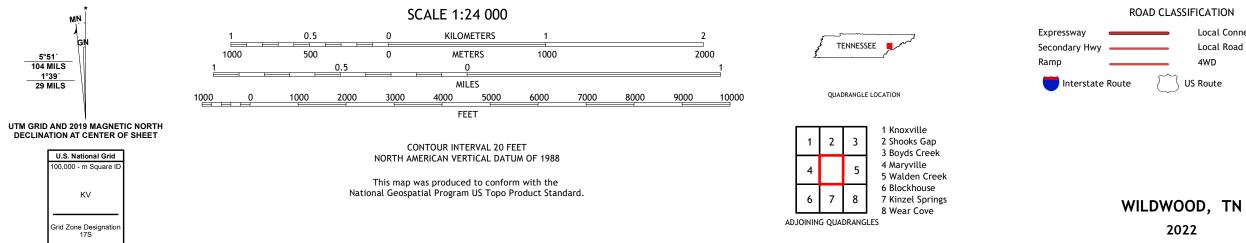
WILDWOOD QUADRANGLE TENNESSEE 7.5-MINUTE SERIES





Produced by the United States Geological Survey North American Datum of 1983 (NAD83) World Geodetic System of 1984 (WGS84). Projection and 1 000-meter grid:Universal Transverse Mercator, Zone 175 This map is not a legal document. Boundaries may be generalized for this map scale. Private lands within government reservations may not be shown. Obtain permission before entering private lands.

Imagery.... Roads..... Names..... Hydrography..... Contours.. Boundaries.... Wetlands... ..FWS National Wetlands Inventory 1984 - 2008



ROAD CLASSIFICATION Local Connector _____ Local Road _____ 4WD US Route State Route 🛑 Interstate Route

2022

