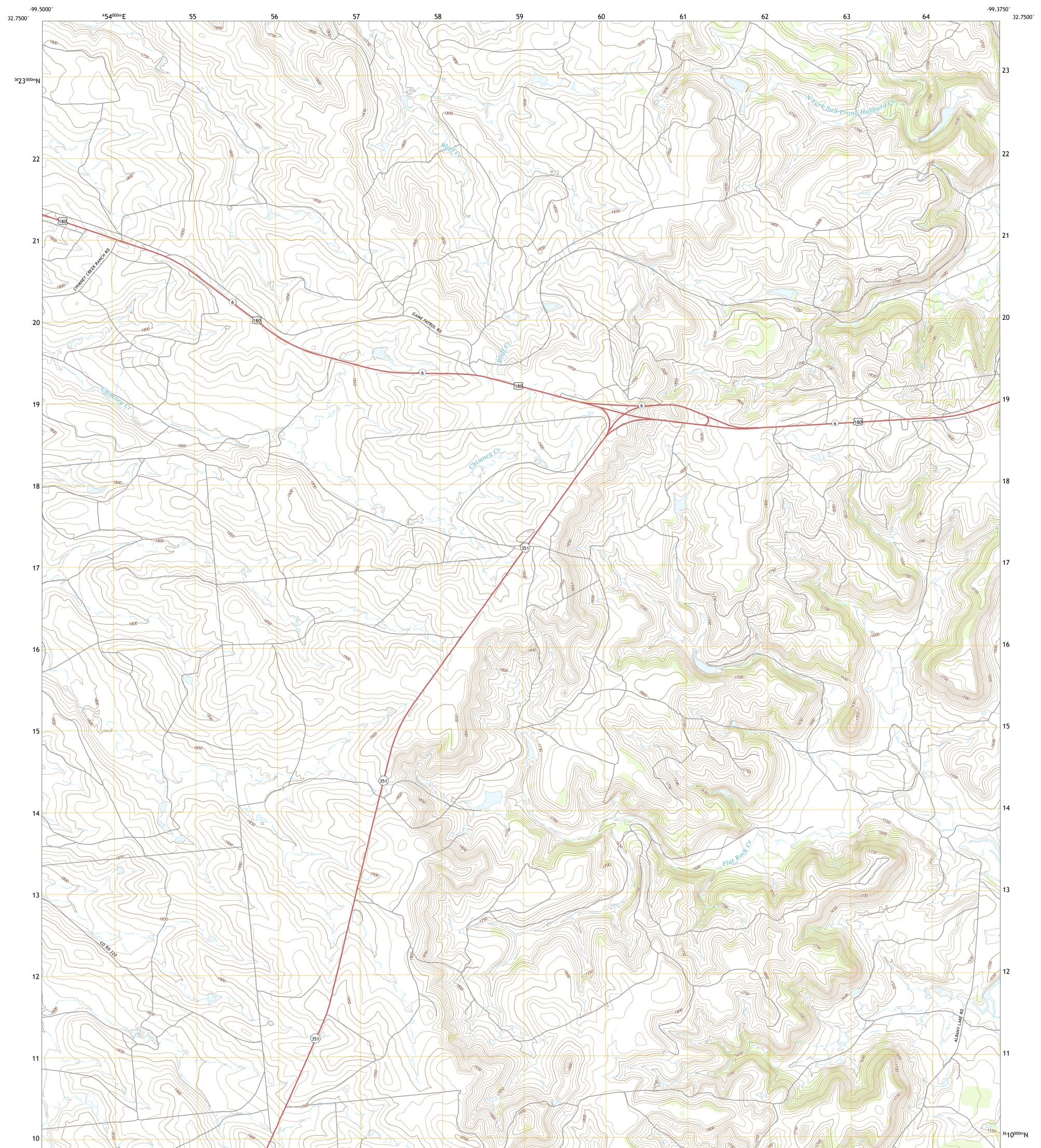
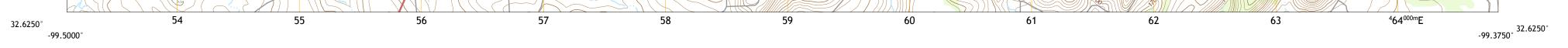


U.S. DEPARTMENT OF THE INTERIOR U.S. GEOLOGICAL SURVEY









Produced by the United States Geological Survey North American Datum of 1983 (NAD83) World Geodetic System of 1984 (WGS84). Projection and 1 000-meter grid:Universal Transverse Mercator, Zone 14S This map is not a legal document. Boundaries may be generalized for this map scale. Private lands within government reservations may not be shown. Obtain permission before entering private lands.

 Imagery......NAIP, October 2016 - November 2016

 Roads......National
 U.S. Census

 Bureau,
 2015

 Names......GNIS, Not Available

 Hydrography.....National
 Hydrography Dataset,

 Contours.....National
 Elevation

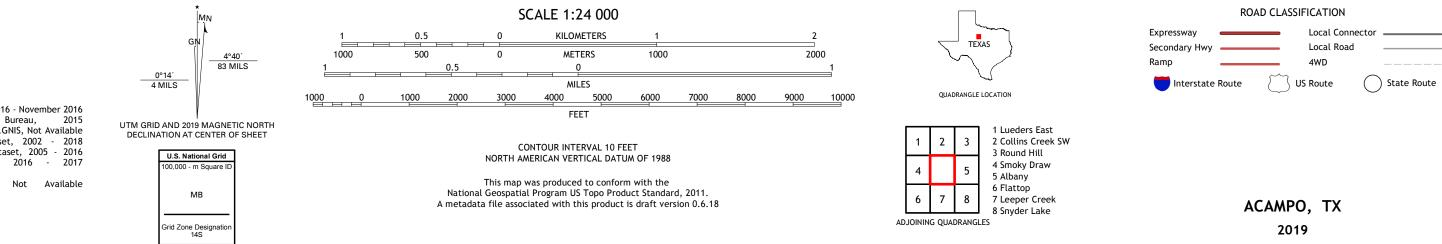
 Dataset,
 2002

 Boundaries......Multiple
 sources; see

 Metlands......FWS
 National

 Wetlands
 Inventory

 Not
 Available



NSN. 7643016394764