
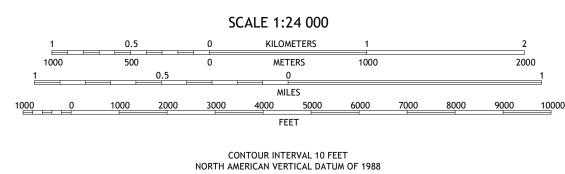


..FWS National Wetlands Inventory Not Available

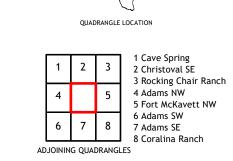


LV

Grid Zone Designation



This map was produced to conform with the National Geospatial Program US Topo Product Standard.



4WD

Secondary Hwy

Interstate Route

Ramp