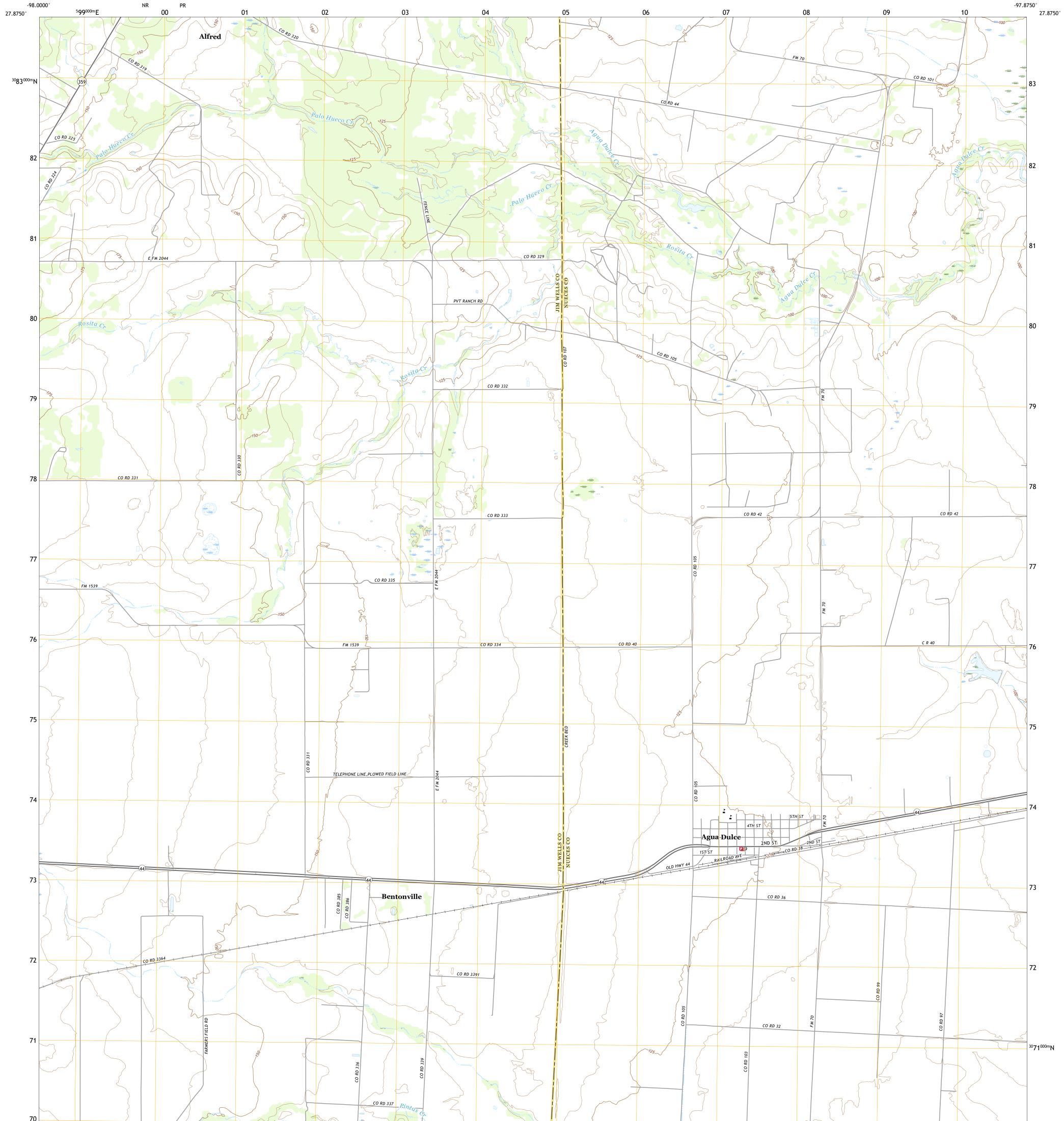


## U.S. DEPARTMENT OF THE INTERIOR U.S. GEOLOGICAL SURVEY









Produced by the United States Geological Survey North American Datum of 1983 (NAD83) World Geodetic System of 1984 (WGS84). Projection and 1 000-meter grid:Universal Transverse Mercator, Zone 14R This map is not a legal document. Boundaries may be generalized for this map scale. Private lands within government reservations may not be shown. Obtain permission before entering private lands.

 Imagery......NAIP, October 2016 - December 2016

 Roads......U.S. Census Bureau, 2015 - 2018

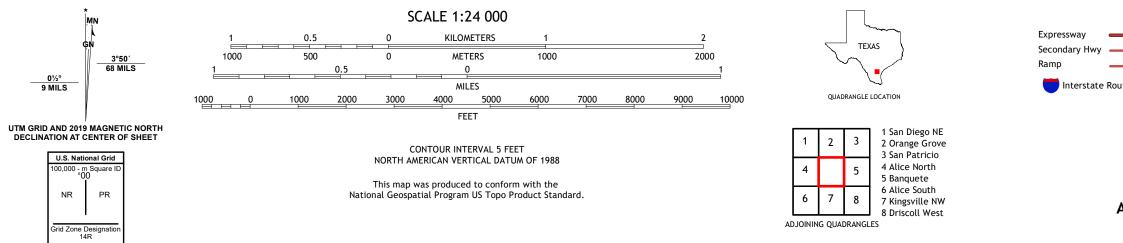
 Names.......GNIS, 1979 - 2022

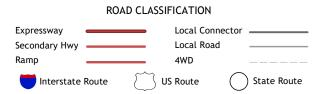
 Hydrography.....National Hydrography Dataset, 2003 - 2018

 Contours.....National Elevation Dataset, 2019

 Boundaries......Nultiple sources; see metadata file 2019 - 2021

 Wetlands......FWS National Wetlands Inventory Not Available







NSN. 7643016394792