


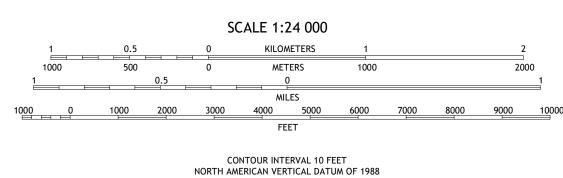
..FWS National Wetlands Inventory Not Available

Produced by the United States Geological Survey

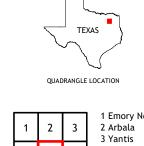


TS

Grid Zone Designation



This map was produced to conform with the National Geospatial Program US Topo Product Standard.



ROAD CLASSIFICATION

US Route

Secondary Hwy -

Interstate Route

Ramp

Local Connector —

Local Road

4WD