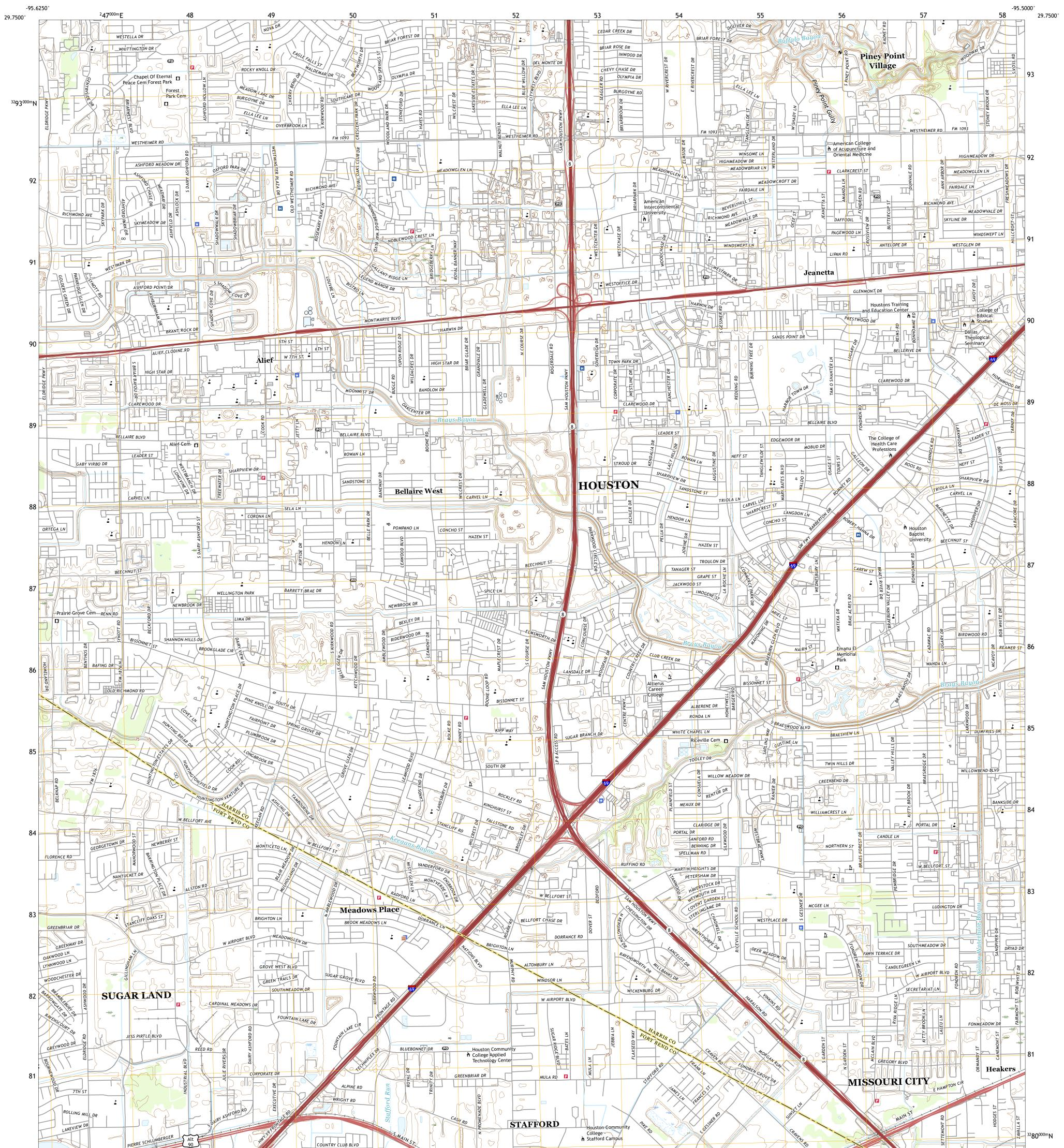
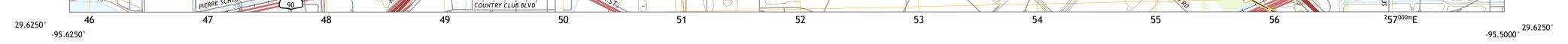


## U.S. DEPARTMENT OF THE INTERIOR **U.S. GEOLOGICAL SURVEY**



ALIEF QUADRANGLE TEXAS 7.5-MINUTE SERIES

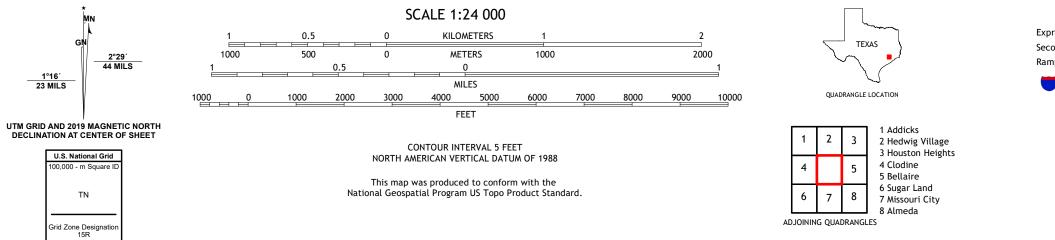




Produced by the United States Geological Survey North American Datum of 1983 (NAD83) World Geodetic System of 1984 (WGS84). Projection and 1 000-meter grid: Universal Transverse Mercator, Zone 15R This map is not a legal document. Boundaries may be generalized for this map scale. Private lands within government reservations may not be shown. Obtain permission before entering private lands.

...NAIP, September 2016 - November 2016 Imagery... 2019 - 2022 Roads. Names.... Hydrography..... ..National Hydrography Dataset, 2002 2018 ....National Elevation Dataset, ...Multiple sources; see metadata file 2019 2010 2021 Contours.. Boundaries... Wetlands.. ..FWS National Wetlands Inventory Not Available GN

1°16′ 23 MILS



ROAD CLASSIFICATION Local Connector Expressway Local Road Secondary Hwy Ramp 4WD US Route State Route lnterstate Route

ALIEF, TX

2022

