
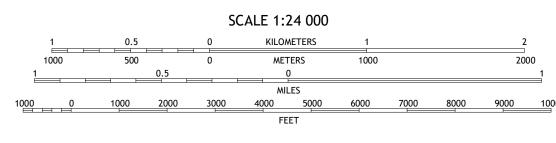


Wetlands Inventory Not Available



Grid Zone Designati 15R

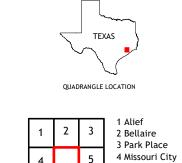


CONTOUR INTERVAL 5 FEET

NORTH AMERICAN VERTICAL DATUM OF 1988

This map was produced to conform with the

National Geospatial Program US Topo Product Standard.



ADJOINING QUADRANGLES

5 Pearland

6 Thompsons 7 Juliff

8 Manvel



TEXAS