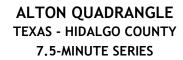
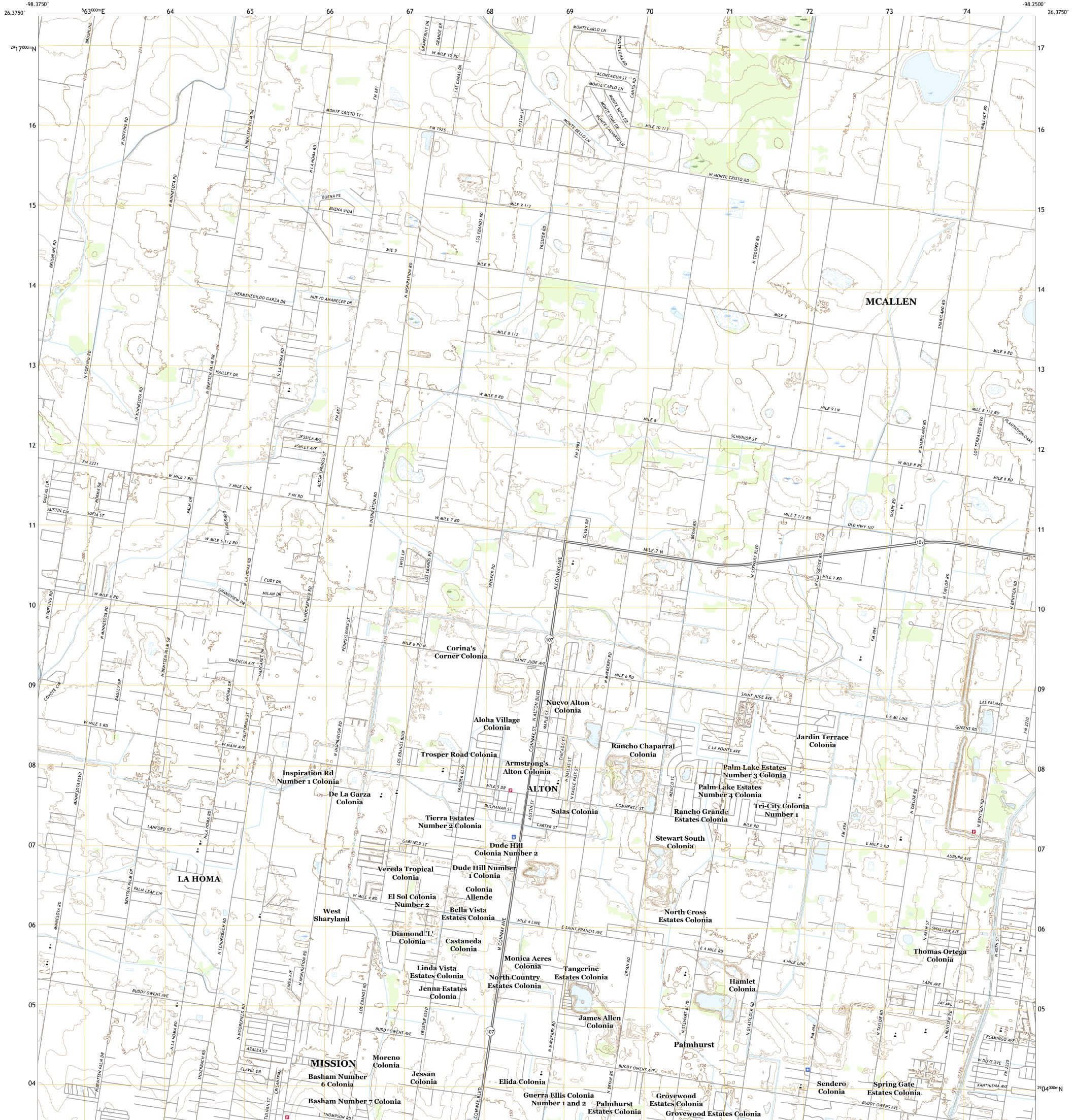


## U.S. DEPARTMENT OF THE INTERIOR **U.S. GEOLOGICAL SURVEY**



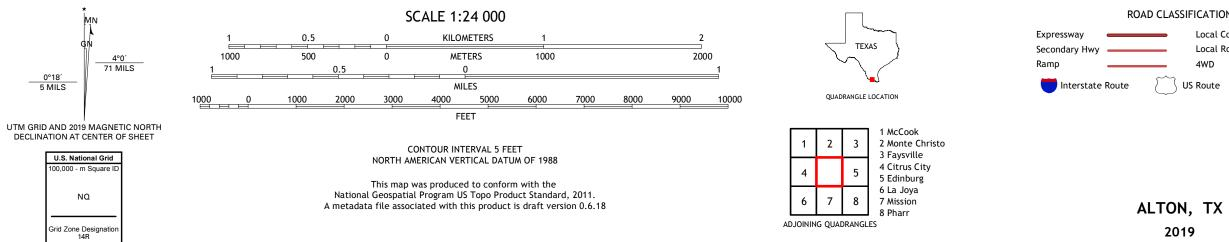






Produced by the United States Geological Survey North American Datum of 1983 (NAD83) World Geodetic System of 1984 (WGS84). Projection and 1 000-meter grid: Universal Transverse Mercator, Zone 14R This map is not a legal document. Boundaries may be generalized for this map scale. Private lands within government reservations may not be shown. Obtain permission before entering private lands.

Imagery.. Roads..... ...NAIP, July 2016 - December 2016 U.S. Census Bureau, 2015 ......GNIS, 2003 - 2018 Names.... ..National Hydrography Dataset, 2002 - 2018 Hydrography..... .....National Elevation Dataset, 2008 - 2012 ...Multiple sources; see metadata file 2016 - 2017 Contours.. Boundaries... Wetlands.. ..FWS National Wetlands Inventory 1983





2019

