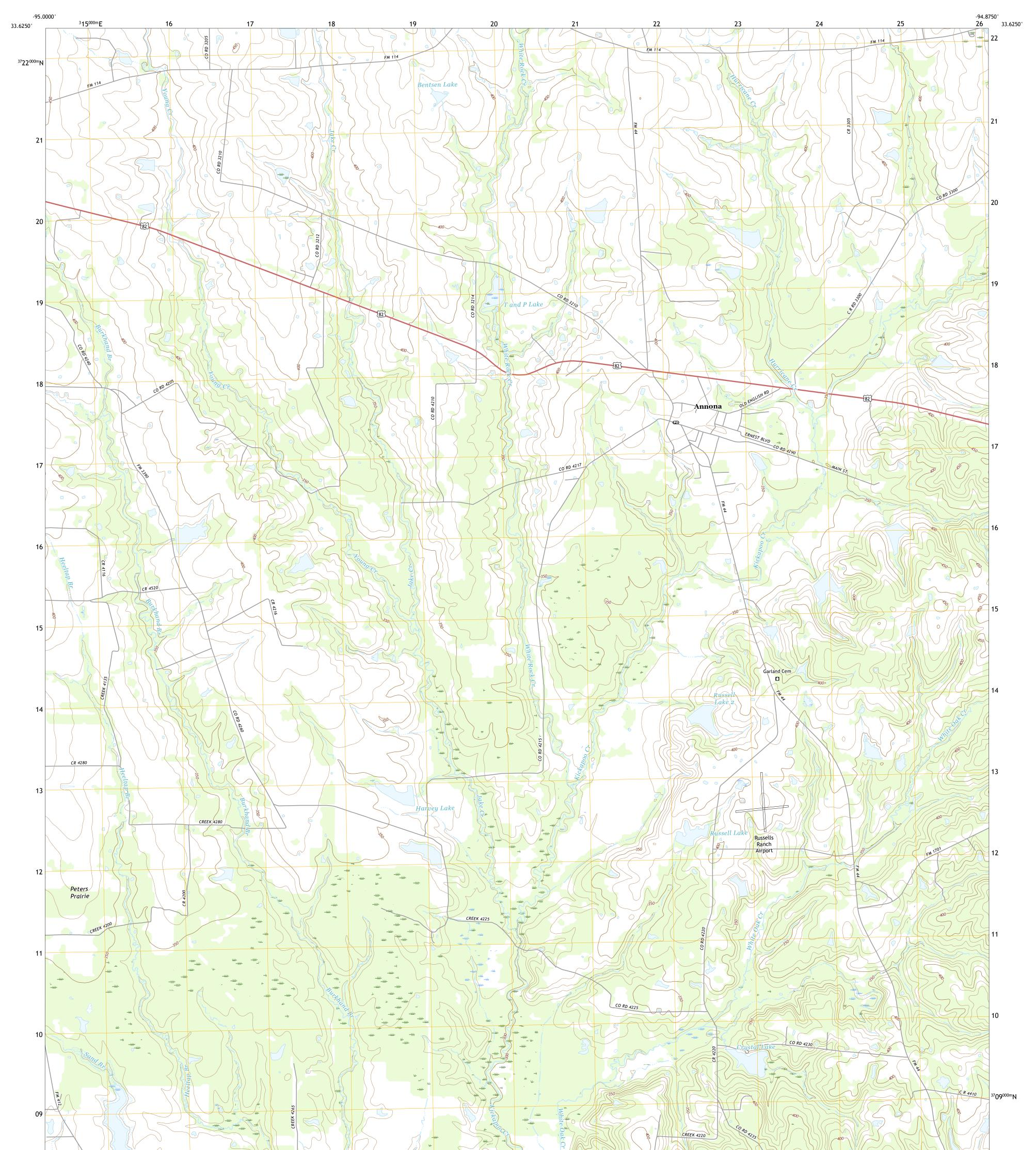
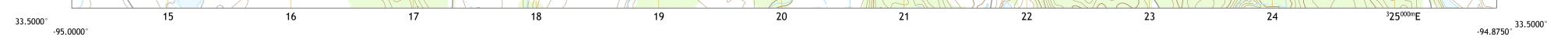


## U.S. DEPARTMENT OF THE INTERIOR U.S. GEOLOGICAL SURVEY



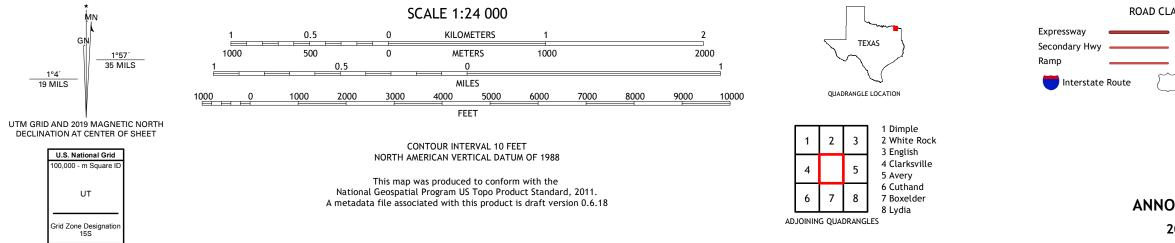
ANNONA QUADRANGLE TEXAS - RED RIVER COUNTY 7.5-MINUTE SERIES





**Produced by the United States Geological Survey** North American Datum of 1983 (NAD83) World Geodetic System of 1984 (WGS84). Projection and 1 000-meter grid:Universal Transverse Mercator, Zone 15S This map is not a legal document. Boundaries may be generalized for this map scale. Private lands within government reservations may not be shown. Obtain permission before entering private lands.

.....NAIP, September 2016 - November 2016 U.S. Census Bureau, 2015 - 2018 .....GNIS, 1979 - 2018 .....National Hydrography Dataset, 2004 - 2018 .....National Elevation Dataset, 2004 .....Autional Elevation Dataset, 2004 Imagery.... Roads..... Names..... Hydrography..... Contours..... Boundaries..... Wetlands... ..FWS National Wetlands Inventory 1982 - 2002



ROAD CLASSIFICATION Local Connector Local Road \_\_\_\_ 4WD US Route State Route

ANNONA, TX 2019

## NSN. 7643016394858 NGA REF NO. US GS X 24 K 1083