


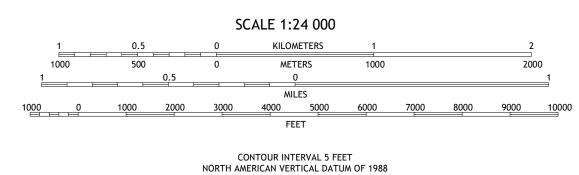
32.8750°

-102.3750°

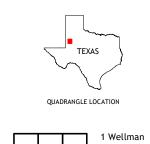


GS

Grid Zone Designation



This map was produced to conform with the National Geospatial Program US Topo Product Standard.



ADJOINING QUADRANGLES

3 Union School 4 Loop 5 Welch West

6 Loop SW 7 Cedar Point 8 Welch SW



⁷57^{000m}E

-102.2500° 32.8750°