

633000mE

³²23^{000m}N

-97.6250° 29.1250°


24

23

22

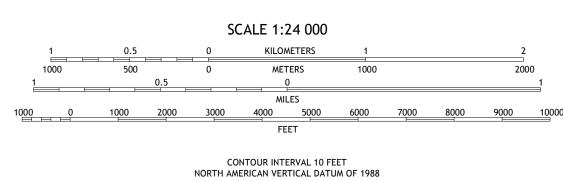
29.1250°

-97.7500°



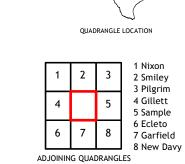
Grid Zone Designatio 14R

25



This map was produced to conform with the National Geospatial Program US Topo Product Standard, 2011. A metadata file associated with this product is draft version 0.6.18

27



29