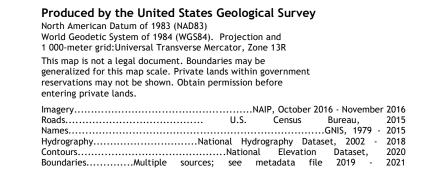


20

621^{000m}E


-103.7500°^{29.5000°}



..FWS National Wetlands Inventory Not Available

29.5000°

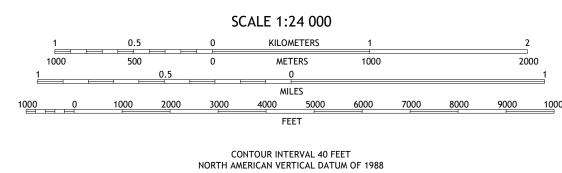
-103.8750°



FN

Grid Zone Designation

13



This map was produced to conform with the National Geospatial Program US Topo Product Standard.

