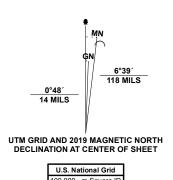
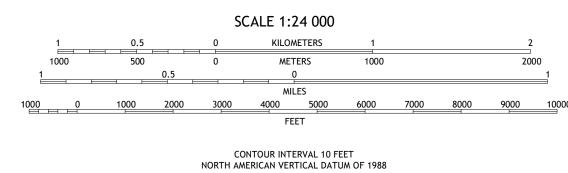


..FWS National Wetlands Inventory Not Available

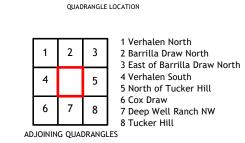


FQ

Grid Zone Designation



This map was produced to conform with the National Geospatial Program US Topo Product Standard.



Secondary Hwy -

Interstate Route

Ramp

ROAD CLASSIFICATION

US Route

Local Road

State Route

4WD