
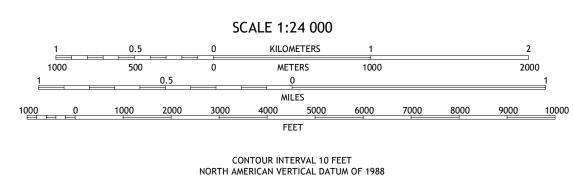


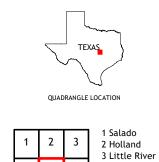
..FWS National Wetlands Inventory Not Available



Grid Zone Designation



This map was produced to conform with the National Geospatial Program US Topo Product Standard.



ADJOINING QUADRANGLES

4 Jarrell 5 Davilla

6 Weir 7 Granger

8 Granger Lake

