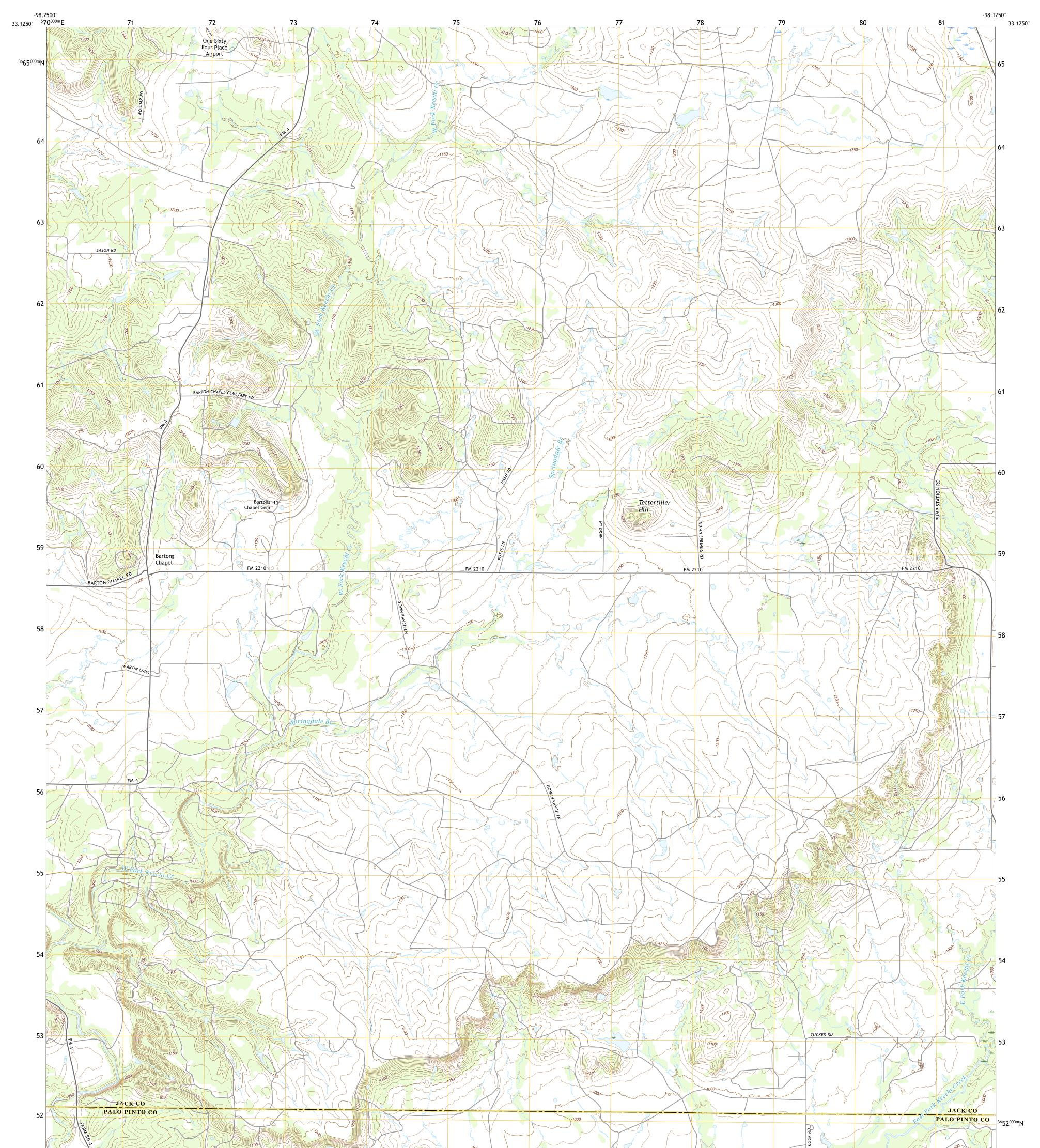
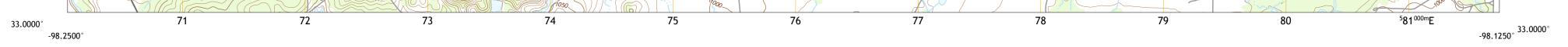


U.S. DEPARTMENT OF THE INTERIOR U.S. GEOLOGICAL SURVEY



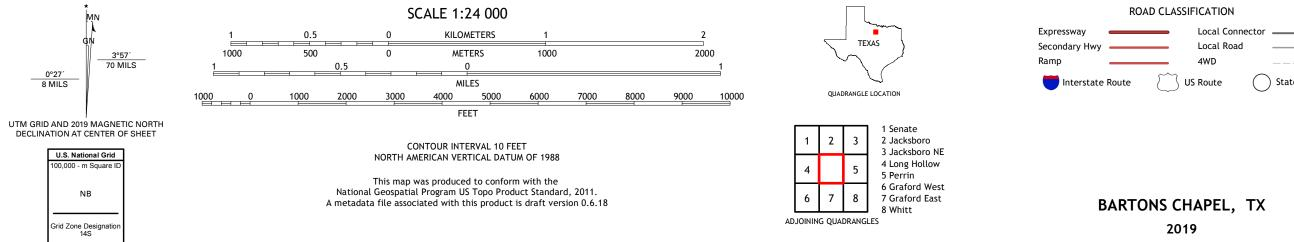
BARTONS CHAPEL QUADRANGLE TEXAS 7.5-MINUTE SERIES





Produced by the United States Geological Survey North American Datum of 1983 (NAD83) World Geodetic System of 1984 (WGS84). Projection and 1 000-meter grid:Universal Transverse Mercator, Zone 14S This map is not a legal document. Boundaries may be generalized for this map scale. Private lands within government reservations may not be shown. Obtain permission before entering private lands.

......NAIP, September 2016 - November 2016 U.S. Census Bureau, 2015 - 2018GNIS, 1979 - 2000 ational Hydrography Dataset, 2003 - 2018National Elevation Dataset, 2016 es; see metadata file 2016 - 2017 Imagery.... Roads..... Names..... Hydrography..... Contours....National Hydrography Dataset, 2003 -.....National Elevation Dataset,Multiple sources; see metadata file 2016 -Boundaries... 1983 Wetlands... ..FWS National Wetlands Inventory



NSN. 7643016394966 NGA REF NO. US GS X 24 K 2544

State Route