
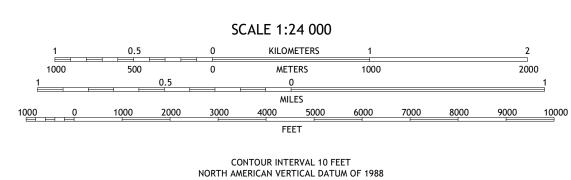


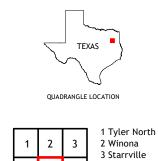
32.2500°

-95.2500°





This map was produced to conform with the National Geospatial Program US Topo Product Standard.



ADJOINING QUADRANGLES

4 Tyler South 5 Hope Pond

6 Bullard 7 Troup West 8 Troup East CO RD 2223



²99^{000m}E

-95.1250°