




Produced by the United States Geological Survey North American Datum of 1983 (NAD83) World Geodetic System of 1984 (WGS84). Projection and 1 000-meter grid:Universal Transverse Mercator, Zone 14R This map is not a legal document. Boundaries may be generalized for this map scale. Private lands within government reservations may not be shown. Obtain permission before entering private lands.NAIP, September 2016 - November 2016 U.S. Census Bureau, 2015GNIS, 1979 - 2018 Imagery... Roads..... Names....National Hydrography Dataset, 2000 - 2018National Elevation Dataset, 2004 - 2008Multiple sources; see metadata file 2016 - 2017 Hydrography.....

..FWS National Wetlands Inventory 1982 - 2005

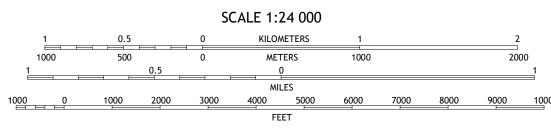
Boundaries...

Wetlands...



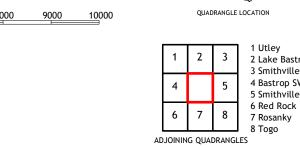
PU

Grid Zone Designation



CONTOUR INTERVAL 10 FEET NORTH AMERICAN VERTICAL DATUM OF 1988

This map was produced to conform with the National Geospatial Program US Topo Product Standard, 2011. A metadata file associated with this product is draft version 0.6.18



1 Utley 2 Lake Bastrop 3 Smithville NW

4 Bastrop SW 5 Smithville

8 Togo

