


⁴39^{000m}E 28.8750° -99.6250°

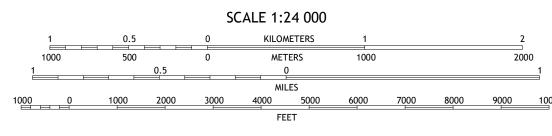
28.8750°

-99.7500°



MS

Grid Zone Designation 14R



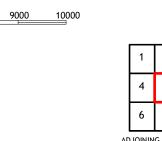
CONTOUR INTERVAL 10 FEET NORTH AMERICAN VERTICAL DATUM OF 1988

This map was produced to conform with the National Geospatial Program US Topo Product Standard, 2011. A metadata file associated with this product is draft version 0.6.18

33

34

32



35