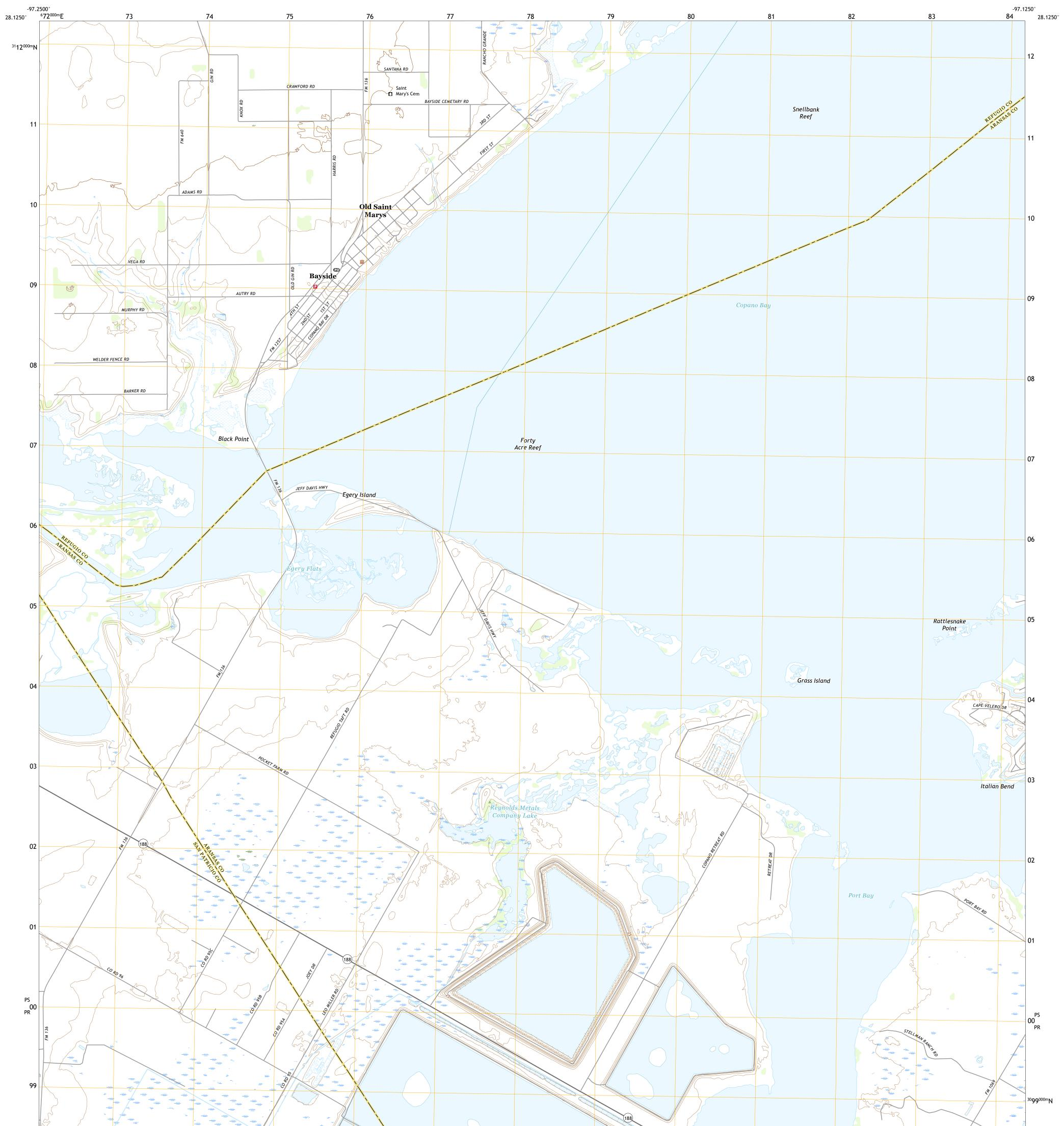
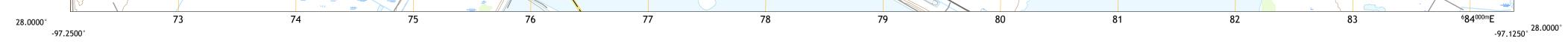


## U.S. DEPARTMENT OF THE INTERIOR U.S. GEOLOGICAL SURVEY



BAYSIDE QUADRANGLE TEXAS 7.5-MINUTE SERIES

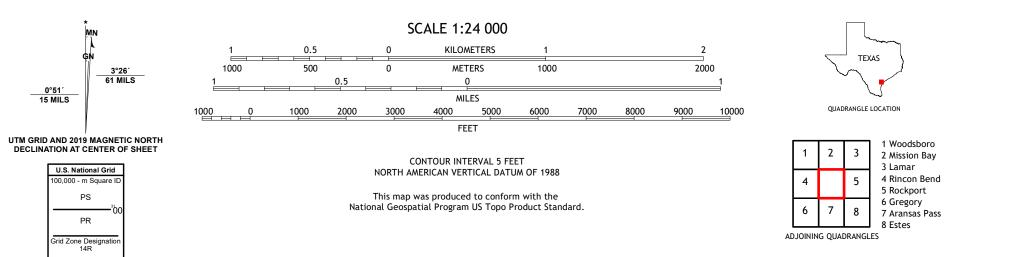




Produced by the United States Geological Survey North American Datum of 1983 (NAD83) World Geodetic System of 1984 (WGS84). Projection and 1 000-meter grid:Universal Transverse Mercator, Zone 14R This map is not a legal document. Boundaries may be generalized for this map scale. Private lands within government reservations may not be shown. Obtain permission before entering private lands.

.....NAIP, September 2016 - December 2016 U.S. Census Bureau, 2015 - 2018 .....GNIS, 1979 - 2022 .....National Hydrography Dataset, 2004 - 2018 .....National Elevation Dataset, 2019 .....Multiple sources; see metadata file 2019 - 2021 Imagery.... Roads..... Names..... Hydrography..... Contours..... Boundaries.....Mu Wetlands... ..FWS National Wetlands Inventory Not Available

0°51´ 15 MILS





BAYSIDE, TX

2022

